In Deep Water

Exposing the hidden impacts of oil and gas on the UK's seas

Uplift

Uplift is a research and campaigning organisation supporting a just transition away from fossil fuels in the UK. Since its establishment in 2021, Uplift has developed leading analysis of the UK's oil and gas sector and the regulatory framework governing the industry. It has also supported campaigns for policy change to align oil and gas production in the UK with its environmental targets. Uplift is the Secretariat for the All-Party Parliamentary Climate Change Group.

Oceana

Oceana is the largest international advocacy organization dedicated solely to ocean conservation. Oceana is rebuilding abundant and biodiverse oceans by winning science-based policies in countries that control one-quarter of the world's wild fish catch. With more than 275 victories that stop overfishing, habitat destruction, oil and plastic pollution, and the killing of threatened species like turtles, whales, and sharks, Oceana's campaigns are delivering results. A restored ocean means that 1 billion people can enjoy a healthy seafood meal every day, forever. Together, we can save the oceans and help feed the world. Report by Uplift and Oceana

Research by

Dr Fiona Gell, MarFishEco, SkyTruth, the Zoological Society of London, Jasmine Wakefield and Uplift

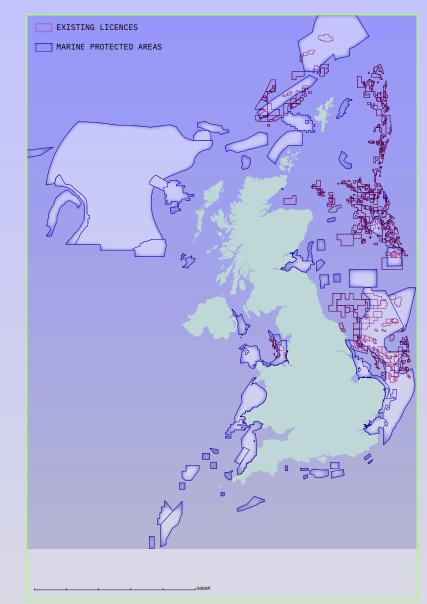
Maps by

MarFishEco, Zoological Society of London and Uplift.

Design by Common Knowledge with Shauna Buckley

Proofreading by Khanya Mabusa

Figure 1. Map of UK's marine protected areas and oil & gas licences



→ EXECUTIVE SUMMARY

AN APPRECIATION OF THE UK'S SEAS

INTRODUCTION

THE IMPACT OF OFFSHORE OIL AND GAS ON THE UK'S MARINE ENVIRONMENT

OUR FUTURE SEAS

CASE STUDIES: MARINE PROTECTED AREA

REFERENCES

For five decades, UK oil and gas production in the North Sea has taken place largely out of sight and, therefore, out of mind for all but those directly involved. Little thought has been given to the impact of drilling thousands of wells and developing hundreds of oil and gas fields on the UK's marine environment.



EXECUTIVE SUMMARY

This report looks for the first time at the harm caused by the oil and gas industry on our seas.

It brings together the available scientific evidence, along with the expertise of marine biologists, satellite imagery analysts and many more. The supporting research, including the hundreds of scientific papers and reports that underpin our work, can be found on our website.

As well as presenting the scientific facts, this report also hopes to help spark a renewed interest in, and appreciation for, the UK's seas and the wonderful, diverse creatures that live in them. Our seas are full of life: from the multicoloured sponges and ancient clams that live on the seabed to the schools of fish, mammals – whales, dolphins and porpoises – and seabirds nearer the surface.

The UK's seas, though, have become industrialised, making them too noisy, polluted, built-up, and disturbed for our rich marine life to thrive.

Now is a critical time for the world's seas and oceans. The climate crisis and increased levels of pollution are putting immense strain on marine ecosystems, just as we are beginning to fully grasp the fundamental role they play in regulating our climate by acting as a vast carbon store. This understanding that we need healthy seas and oceans has finally translated into a global target for governments to protect 30% of the global ocean by 2030.

The UK government has created a network of Marine Protected Areas here too which it aims to make safe from damaging human activity such as industrial fishing. But many of these areas are now threatened by proposed new oil and gas developments. This report shows that over a third of new oil and gas licences offered in the most recent licensing round are within or overlap with UK Marine Protected Areas, threatening their ability to protect and restore marine life. When asked, threequarters of the UK public are opposed to oil and gas developments in protected areas of the sea.

This report, then, is not just a stocktake of the harm that oil and gas drilling does to our seas but also asks us to pause and think: do we continue down this path of industrialisation of our seas, or is now the time to start to protect and restore their wonder.

→ EXECUTIVE SUMMARY

AN APPRECIATION OF THE UK'S SEAS

INTRODUCTION

THE IMPACT OF OFFSHORE OIL AND GAS ON THE UK'S MARINE ENVIRONMENT

OUR FUTURE SEAS

CASE STUDIES: MARINE PROTECTED AREA

REFERENCES

Key findings

There are three core areas of concern when it comes to the harm caused by oil and gas developments on our seas.

Pollution from oil, chemicals and noise

Oil and gas development is a major source of pollution in our seas, including oil spills, the release of chemicals and micro-plastics during all phases of production, and a wide range of noise pollution.

Chronic oil pollution, for example, is released in wastewater and in small but routine spills, often unreported or underreported. This can lead to large volumes of oil being released into the sea, including in protected areas. Exploration, drilling, and decommissioning of oil and gas infrastructure also lead to the release of toxic chemicals, including PAHs and mercury, which cause harm to individual creatures across species populations and whole ecosystems. Micro-plastic waste is also released as part of the extraction process, directly polluting the marine environment.

Noise pollution, again created by all stages of oil and gas production, is another major cause of harm, impacting entire ecosystems. In particular, seismic airgun surveys – the loudest and most damaging source of anthropogenic marine noise pollution, which is used almost exclusively in offshore oil and gas exploration – causes severe harm to protected marine mammals, commercially important fish species and invertebrates.

These impacts, plus continuing to license new projects increases the risk of major oil spills, which can have devastating and long-term impacts on marine ecosystems. In the North Sea basin, this risk increases as deeper and less accessible sites are exploited.

Permitting new oil and gas activity in designated protected areas **fundamentally undermines their potential to restore biodiversity**.

Harm to habitats, food chains and the UK's rich marine life

Beyond creating these types of direct pollution in our seas, oil and gas developments are harming some of the UK's precious marine habitats, vital food chains and whole ecosystems.

The UK is home to some extraordinarily biodiverse habitats, such as deep sponge communities, cold water corals, deep sea mud and biogenic reefs. As oil rigs and other infrastructure are built on or near some of these, it is leading to habitat loss, some of which could take decades or more to recover, if at all.

These habitats play an important role in our seas. Deep-sea sponge communities and cold-water corals, for example, cycle nutrients in the ocean. Losing or degrading these habitats jeopardises this crucial function. Oil and gas activity also has multiple negative effects on plankton, the basis of marine food webs, from noise and oil pollution, persistent chemicals and contamination by microplastics.

The impacts of oil and gas developments combine and exacerbate the many other pressures we are putting on our seas, from shipping to fishing, resulting in cumulative impacts that are difficult to measure and mitigate.

Weakening the UK's seas when we need to restore them

Allowing continued investment in new oil and gas developments will mean decades more of these impacts on the UK's marine environment at a time when we need to be investing in restoring our seas.

Permitting new oil and gas activity in designated protected areas fundamentally undermines their potential to restore biodiversity and provide the many other benefits – from supporting sustainable fisheries to protecting our coasts – that we gain from having a thriving marine environment.

UK waters play a critical role too in tackling the climate crisis. Expanding oil and gas production impacts our seas' ability to act as a carbon store both directly, weakening this function by degrading the marine environment and increasing emissions. The continued burning of fossil fuels is having a catastrophic impact on the world's oceans and seas. Unless it is rapidly halted, it will lead to the ecological collapse of many marine ecosystems.

EXECUTIVE SUMMARY

→ AN APPRECIATION OF THE UK'S SEAS

INTRODUCTION

THE IMPACT OF OFFSHORE OIL AND GAS ON THE UK'S MARINE ENVIRONMENT

OUR FUTURE SEAS

CASE STUDIES: MARINE PROTECTED AREA

REFERENCES

An appreciation of the UK's seas

Imagine an ocean where the seabed erupts in flurries of yellow and orange and white sponges, where delicate sea pens sway like elegant feathers in a gentle current, where ancient thick-shelled molluscs, older than many of our cathedrals, record the past like quiet sentinels.

Imagine harbour porpoise, sleek, shiny, and purposeful, gently breaking the surface and surging after shimmering schools of sand eels, streaked with iridescent blue, and flurries of herring glinting silver in the sunlight of the surface waters. Imagine the huge blue bulk of a breaching humpback whale, the flash of white on its pectoral fins, and the gnarled encrusting barnacles around its jaw. Imagine a water column rich with the life-sustaining swirl of phytoplankton. The industry and intent of the zooplankton – small shrimps, fragile-shelled larval molluscs and baby fish – hatching and feeding and settling.

Imagine great schools of copper-tinged cod swimming over a seabed alive with invertebrates; horse mussel reefs forming undulating mounds and oyster reefs with layer upon layer of shells creating homes and habitats for hundreds of species. Gannets diving from above at lightning speeds and surfacing to digest their fishy prey. Storm petrels flying just above the surface and great rafts of guillemots congregating.

These vibrant scenes are not describing a tropical paradise half the world away. They are describing the great, diverse expanse of the North Sea stretching up from the French coast to the Norwegian Sea and from the enclosed waters of the Irish Sea.

These are not muddy wastelands or featureless sands, but rich, productive ecosystems that provide homes to a huge variety of animals and plants and play an essential role in preventing climate breakdown and in supporting the health and well-being of the UK's population. Decisions are being made right now that could **significantly alter the prospects for our seas** and the diverse and wonderful species they sustain.



If you look at a map overlaid with the uses of UK waters, it is hard to imagine the richness of the marine ecosystems that remain. The sea appears to be studded with oil rigs and gas platforms, pipelines and cables, and heavy industry. It is crisscrossed with shipping routes and patchworked with fishing grounds.

There are oil spills and a constant trickle of oil from wastewater. The speckled patterns of these dark slicks on the surface can be clearly seen in satellite images. The oil coats seabirds and otters, and is inhaled

IN DEEP WATER

CONTENTS

EXECUTIVE SUMMARY

→ AN APPRECIATION OF THE UK'S SEAS

INTRODUCTION

THE IMPACT OF OFFSHORE OIL AND GAS ON THE UK'S MARINE ENVIRONMENT

OUR FUTURE SEAS

CASE STUDIES: MARINE PROTECTED AREA

REFERENCES

by sei whales and harbour porpoises as they come up to the surface to breathe. It coagulates into tar balls or disperses into tiny droplets, which sink and take the pollution to the rich benthic habitats beneath – the horse mussel reefs, cold-water corals, and delicate sponge forests.

Toxic chemicals and microplastics slowly disperse away from the oil and gas rigs where they have been discarded and are gradually ingested by the worms and shrimps and small bivalves at the bottom of the food chain, making their way up through the sand eels and snails to the dolphins and whales. Historic pollution is unearthed from the seabed sediments around old oil and gas rigs, disturbed by new developments or natural activities.

And the noise is incessant. The deep boom of seismic surveys, always underway somewhere, travelling for hundreds of kilometres; the judder of enormous ship engines; the blasts of construction; the whine of drilling to extract resources from beneath the seabed.

At the same time, as we continue to burn fossil fuels, the seas are getting warmer, disrupting the seasons and cycles on which marine ecosystems depend and forcing the more northern species in UK waters to retreat into colder waters. Marine heatwaves are becoming more frequent, devastating corals and other temperature-sensitive marine life. Rising carbon dioxide in the atmosphere is also changing ocean chemistry, depleting essential dissolved oxygen, acidifying the sea, and causing shelled creatures to lay down thin and inadequate shells.

The UK's waters are now networked with Marine Protected Areas (MPA), and there are new Highly Protected Marine Areas (HPMA) to come. Well-protected MPAs enhance biodiversity within their boundaries and beyond, boost fisheries and support the restoration of healthy, effectively functioning ecosystems. This in turn, helps the ocean provide its vital climate regulating services and can boost the capacity of marine habitats and species to lock down carbon that would otherwise be contributing to carbon dioxide in the atmosphere.

The protection of the UK's existing MPAs is patchy, ranging from a tiny number of no-take fishing zones to large, designated areas with limited protection in place, but this is improving. Restoration projects are underway to rebuild the lush seagrass meadows, resplendent oyster banks and biodiverse horse mussel reefs that we have lost. Our seas are being reshaped for a new future and their importance in supporting effective climate action is increasingly acknowledged. But a large proportion of these sites are at risk from current and potential new oil and gas within their boundaries, very close by or within the radius of influence of pollution, noise, and other impacts.

One single action could vastly improve the health of the UK's precious seas and the bounty they bring us: ceasing new oil and gas developments. As existing oil and gas installations reach the end of their lifetime and are appropriately decommissioned, they will be to some extent replaced by offshore wind farms. These offshore renewables are essential for our carbon-free future and, whilst their less significant impacts must be mitigated,¹ they do not have the high-intensity seismic noise, the routine chemical pollution, the oil spill risks or the toxic legacy of oil and gas.² Nor, of course, the climate impacts.

If the UK government stopped approving new oil and gas developments, the benefits to our wonderful sea life will be endless. Most obviously, it would help the UK deliver its essential emissions reduction targets, which would help reduce the multiple impacts of climate change on the ocean. But the wider ecosystem benefits could be game-changing for UK marine conservation too.


This report outlines how continuing to approve new oil and gas is contributing in a major way to the myriad problems facing the UK's seas, just at the time when we need our marine ecosystems to be as healthy as possible.

The government can **end the fossil fuel industrialisation of our beautiful, bountiful seas**, starting with a cessation of new oil and gas projects.

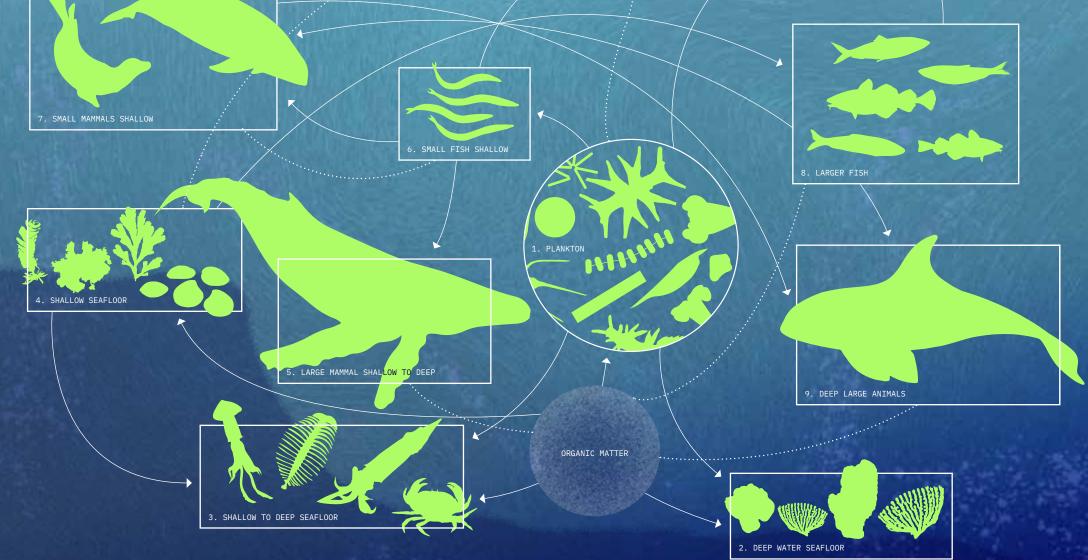
Then together, we must build a vision for our maritime area for the 21st century where marine ecosystems are brimming with biodiversity and where the wealth of benefits they bring to people and the planet are our top priority.

Figure 2. The diversity of UK marine life

A simplified food web of marine creatures and the depth they are found. Arrows represent food sources and dotted lines represent energy and organic matter fluxes







EXECUTIVE SUMMARY

AN APPRECIATION OF THE UK'S SEAS

→ INTRODUCTION

THE IMPACT OF OFFSHORE OIL AND GAS ON THE UK'S MARINE ENVIRONMENT

OUR FUTURE SEAS

CASE STUDIES: MARINE PROTECTED AREA

REFERENCES

Introduction

In the current climate emergency, the advice on new fossil fuel extraction is clear; most of the planet's fossil fuel reserves must stay in the ground to have any chance of meeting the climate targets required to restrict temperature increases to 1.5 °C.³

Our understanding of the ocean's role in climate change mitigation and adaptation is increasing, but a rapidly degrading ocean has less capacity to continue in this role.

Our global efforts should focus on reducing the need for fossil fuels through improved energy efficiency, eliminating waste, and investing in renewable energy alternatives. The climate change case for this transition is clear and uncontroversial and has been the position of the International Energy Agency since 2021.⁴ This stance is increasingly being committed to by a growing number of countries in the Beyond Oil and Gas Alliance, which are following up on ambitious emissions reduction commitments with the necessary move away from the extraction of fossil fuels.



The UK has a laudable and ambitious series of legally binding emissions reduction targets to reduce emissions by 68% by 2030, 78% by 2035 and net zero by 2050 that were heralded as worldleading when they were announced in 2021.⁵ Recent policy changes, however, have seen an increasing commitment to continuing to support, facilitate and even incentivise new offshore fossil fuel developments, which risks undermining the UK's international obligations, including those made under the Paris Agreement,⁶ and the UK's previous position as a climate leader.

For over 30 years leading offshore oil and gas companies have built their businesses and lobbied against climate action with the knowledge of the impacts of the global temperature rises they were causing.^{7,8} It is now known that scientists at Exxon, for example, had the same level of understanding of the seriousness of the climate change impacts of fossil fuel use as government scientists and academics. However, they actively worked to cover up this evidence and lobby strongly against government climate initiatives despite that knowledge⁷ ExxonMobil continues to extract oil and gas from over 40 sites in the North Sea.⁹

The marine environment has come increasingly under pressure in the past century, and these harmful impacts have accelerated in the past decade,¹⁰ reducing its capacity to deliver ecosystem 'services',¹¹ from fisheries to coastal protection, water quality to climate regulation.^{12,11} Ocean ecosystems have so far provided a buffer for the impacts of rising greenhouse gases in the atmosphere, absorbing a large proportion of the additional carbon dioxide produced.¹³ Marine ecosystems have also helped us adapt to the already visible impacts of climate change by protecting our coasts from erosion,^{14,15} providing lower carbon food sources^{16,17} and protecting communities from increasingly extreme weather conditions.¹⁸ Our understanding of the ocean's role in climate change mitigation and adaptation is increasing¹⁹⁻²¹ but a rapidly degrading ocean has less capacity to continue in this role.

There is a common misperception that British seas, particularly our offshore environment, are boring, featureless, and bland, however, this could not be further from the truth. From cold-water coral reefs to fin whales, our seas are rich, productive, and worth protecting. What happens in these offshore areas is often invisible from shore and challenging to monitor and measure, but it is essential that the marine ecosystems are well-managed and protected from harm.

EXECUTIVE SUMMARY

AN APPRECIATION OF THE UK'S SEAS

INTRODUCTION

→ THE IMPACTS OF OFFSHORE OIL AND GAS ON THE UK'S MARINE ENVIRONMENT

OUR FUTURE SEAS

CASE STUDIES: MARINE PROTECTED AREA

REFERENCES

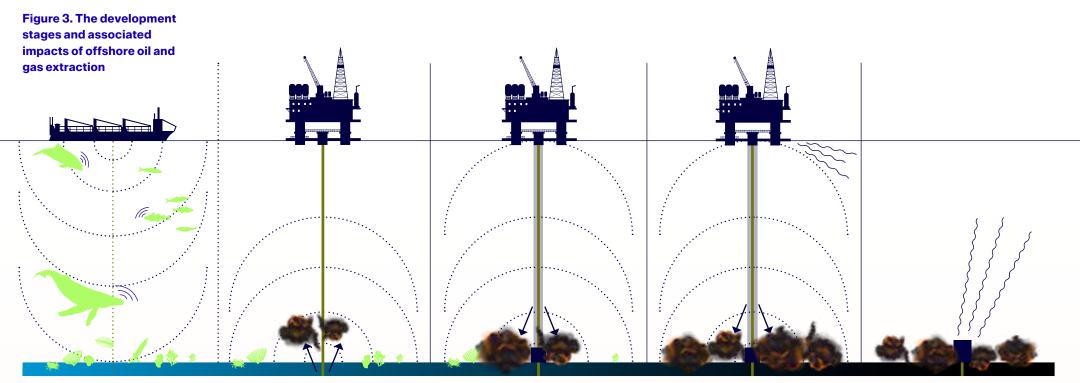
The impact of offshore oil and gas on the UK's marine environment

There are a whole series of phases in the offshore oil and gas industry, from exploration to production and decommissioning of an oil rig or gas platform.² Extraction rigs and other installations are usually designed to operate for 15-30 years but are often used for longer.²³ Extraction can continue for over 30 years, so projects approved now may still be producing fossil fuels after the UK's 2050 net zero target.⁵ The projects without an exploration licence and not yet built certainly will be.

Each stage has a different set of impacts on the marine environment, and each new licence represents a long-term series of consequences for the health of our seas.²

Some of the impacts of offshore oil and gas are more apparent than others. The construction of infrastructure like oil rigs and gas platforms modify the seabed,²⁴ building pipelines and refineries to bring oil and gas to shore impacts on coastal habitats and catastrophic oil spills risk killing seabirds²⁵ and oiling miles of coastline, with dispersal attempts causing additional damage.²⁶

However, many more impacts are much less obvious but nonetheless are degrading our marine ecosystems and contributing to global emissions. Leaking installations and intentional flaring of gas, for example, result in significant methane emissions, the most potent greenhouse gas, which are not usually properly accounted for in the national emissions inventory.²⁷ Oil and gas developments in UK waters are also affecting every link in the food chain and, because of this, affect the essential services and wider benefits that we rely on the ocean to supply.²⁸



6 YEARS

EXPLORATION

Seismic and other surveys to determine geological structure of sub-surface and sea-surface

Seismic surveys cause multiple negative effects on sea creatures. These impacts include, but are not limited to, sound avoidance, stress, hearing loss, interference with communication and death.

EXPLORATION

First exploratory wells

Marine noise, seabed disturbance and habitat loss, drill cuttings disposed on seabed.

4 YEARS

APPRAISAL

To determine economic feasibility

The drilling of exploratory wells causes marine noise, seabed disturbance and habitat loss. Drill cuttings disposed on the seabed smother benthic habitats.

15-30 YEARS

DEVELOPMENT & PRODUCTION

Drilling of wells & pipe laying

These activities create seabed disturbance and habitat loss, smothering creatures like sponges and corals. Drilling also creates marine noise and releases pollutants.

Extraction of oil and gas

Flaring (burning gas) and venting (direct release) emit greenhouse gases. Produced water containing oil and chemical pollutants can be released, contributing to chronic oil pollution (see images on page 12). Other pollution sources include the disposal of sewage water and drains.

MAY TAKE DECADES OR NEVER RECOVER ABANDONMENT

Well plugging with cement There is a risk of oil and gas leaks if not plugged correctly.

Structure cut below surface and left in place or installations are demolished

If demolished artificial reefs are removed and destroyed. Long buried toxic chemicals can be released as sediments are disturbed. Naturally occurring radioactive materials from petroleum reserves can build-up in pipes, which can then be released.

EXECUTIVE SUMMARY

AN APPRECIATION OF THE UK'S SEAS

INTRODUCTION

→ THE IMPACTS OF OFFSHORE OIL AND GAS ON THE UK'S MARINE ENVIRONMENT

OUR FUTURE SEAS

```
CASE STUDIES: MARINE PROTECTED AREA
```

REFERENCES

2.1 Pollution

Pollution is the most widely researched and accounted for impact of the offshore oil industry. Catastrophic spills like the Exxon Valdez in 1989 in Alaska, the Braer in the Shetland Isles in 1993 or BP's Deep Water Horizon event in the Gulf of Mexico in 2010 demonstrated the immediate wildlife disasters associated with big oil spills²⁹⁻³¹ as well as the great depths and vast areas over which severe impacts were experienced.³² Subsequent monitoring and research have also shown the less visible and long-term impacts on coastal and ocean ecosystems³³⁻³⁵ and demonstrated the toxic legacy that remains decades after a big spill.^{33,35}

The probability of a major oil spill in UK waters is relatively low,²⁸ however, the risks associated with a major spill if it did occur are tremendous and as oil extraction moves into deeper, more challenging sites, the risk of spills increases. Additionally, it is more challenging to respond to a major deepwater spill and to properly document the marine environmental impacts.³⁷ A recent study found the number of reported incidents (blowouts, oil spills, injuries etc.) at platforms was correlated with depth and that for every additional 100 feet of depth, there was an 8.5% increase in the probability of a reported incident.³⁶ There are also indications that while oil spills from tankers have decreased in frequency, deepwater blow-outs and pipeline issues have become more common.³⁸ This is particularly concerning given the major proposed new oil developments in deep water West of Shetland: Rosebank, Cambo and Clair South.

It is a long time since the UK has seen a major oil spill, and that has led to some level of complacency about the risks and consequences if we were to have one. When 72,000 tonnes of crude oil spilt from the Sea Empress off the Welsh coast in 1996, there were wide-ranging impacts on coastal habitats, including saltmarsh³⁹ and major impacts on seabird populations that lasted for years after the event.⁴⁰ Three years earlier, the Braer oil tanker ran aground in Shetland releasing over 84,000 litres of light crude oil. This resulted in elevated levels of polycyclic aromatic hydrocarbons - or PAHs – in fish and shellfish,⁴¹ oiling of sea otters⁴² and respiratory illnesses in grey seals.⁴³ It also had major impacts on local fisheries, with fishing excluded within 400 miles of the spill and reported impacts on herring spawning and scallop fisheries.⁴⁴

If a major deep-sea blowout of an oil well were to occur in the proposed Rosebank oilfield, depending on the conditions, it could

result in a series of catastrophic impact. It would affect the fragile, deep water coral habitats and ocean quahog aggregations within the site, horse mussel reefs and herring spawning grounds further afield, as well as seabirds, sea otters' resident in coastal waters and migrating fin whales and sei whales.

Modelling shows that a major oil spill from Rosebank could risk serious impact to at least 16 UK Marine Protected Areas.

Oil spills harm marine mammals in many ways, for example, through direct contact with oil when swimming, swallowing oil when feeding in contaminated areas or on oiled prey, or through inhaling toxic vapours at the surface. Some marine mammals may die immediately from oil spills, and there is evidence from many species for longer-term health issues and on the number of young they produce, affecting populations and whole ecosystems.³⁵ Major oil spill incidents in the Shetland Islands,⁴⁶ for instance, including the Braer oil spill⁴² led to deaths and long-term population changes among European otters.

Long-term impacts on fisheries can also be significant. The BP Deepwater Horizon oil spill took place during a key time for fish spawning. It was estimated to have resulted in the direct death of between 2 and 5 trillion fish larvae in the area – leading to long-term production losses.⁴⁷ In the UK and USA, high PAH levels have been found in seafood following major oil spill events, putting consumers at risk as well as fish and shellfish.⁴⁸

Oil contamination also causes cardiac arrest and high levels of mortality in blue mussels and horse mussels,⁴⁹ two key reef-building species that create productive biodiversity hotspots in UK waters.⁵⁰ Chemicals are often used to help disperse the oil, and while these may address some of the more visible impacts of oil spills, for example, the oiled birds and the impact on seals and other marine mammals, they can be damaging to other species, including cold-water corals^{51,52} and spawning fish.³¹

EXECUTIVE SUMMARY

AN APPRECIATION OF THE UK'S SEAS

INTRODUCTION

→ THE IMPACTS OF OFFSHORE OIL AND GAS ON THE UK'S MARINE ENVIRONMENT

OUR FUTURE SEAS

CASE STUDIES: MARINE PROTECTED AREA

REFERENCES

Major accidental oil spills and blowouts are not, though, the main source of oil contamination in UK seas. The vast majority comes from something called *produced water*. This is the water that is extracted from deposits along with oil as part of the production process. It has been identified by the OSPAR Commission, which is the international body overseeing protection and offshore activities in the Northeast Atlantic, as accounting for 95-99% of all reported oil discharges to the region's waters between 2009 and 2018 (except for 2011-12 when a large oil spill accounted for 11-12%).^{53,54} There are fifteen governments under OSPAR, and due to a higher proportion of older and less efficient installations,⁵³ the UK was identified as having the highest concentration of oil in produced waters in all of OSPAR's fifteen governments. Chronic oiling is the ongoing release of smaller, everyday oil slicks, mainly from anthropogenic sources,⁵⁵ and produced water is a major source of chronic oiling, which is still prevalent in offshore areas. Some of these releases are reported, and data is available on the size and location of the release. Others are not reported but are large enough to be picked up by satellite imagery. The oil released from these spills has the same potential to kill seabirds^{56,57} and sea life and to significantly impact the life chances and reproductive success of others.

This chronic oiling is going on under the radar but with a potentially enormous cumulative effect, adding significantly to the overall impact of the industry. Research from Skytruth and Uplift using satellite imagery and artificial intelligence has revealed the extent of North Sea chronic oiling, and its geographical spread is extensive, representing large volumes of oil (Figure 4).

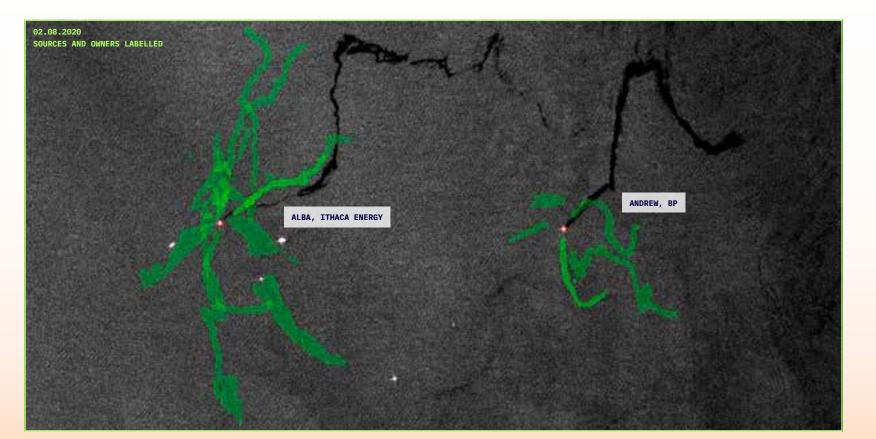


Figure 4. European Space Agency Sentinel-1 satellite image showing two ~20 km long oil discharges 210 km North-East of Aberdeen.

The green shapes show other slicks detected by SkyTruth's AI-powered Cerulean system over a two-year period from the same rigs.

EXECUTIVE SUMMARY

AN APPRECIATION OF THE UK'S SEAS

INTRODUCTION

→ THE IMPACTS OF OFFSHORE OIL AND GAS ON THE UK'S MARINE ENVIRONMENT

OUR FUTURE SEAS

CASE STUDIES: MARINE PROTECTED AREA


REFERENCES

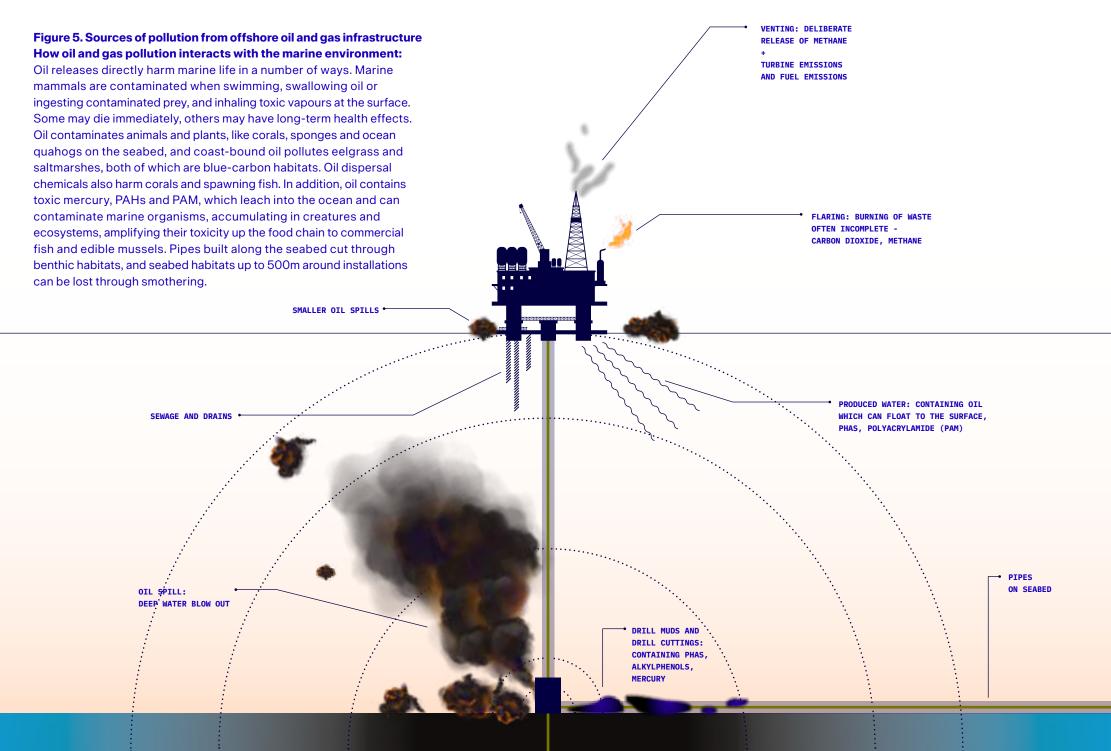
Whales, dolphins and seabirds, and some of our most endangered species and habitats are subject to a constant flow of small oil spills, which, added together represent an enormous source of pollution.

In addition to oil, other pollutants are associated with produced water, including toxic chemicals added to the drilling process.⁵⁸ These chemicals are generally expected to be present in high enough concentrations to impact marine life within an area up to a kilometre from drilling activities.^{59,60} They have also been shown, in both field studies and laboratory experiments, to cause skeletal deformities in haddock,⁶¹ permanent changes to genetic material and cancer-causing changes to DNA,⁶² reduced filtration rates in bivalves⁶⁰ and reduced growth and survival in other marine species.²⁴

Polyacrylamide (PAM), for example, is commonly used in oil extraction and found in high concentrations in waste water.⁶⁸ It persists in the environment and can also degrade into highly toxic and carcinogenic acrylamide, which can impact ecosystems and has also been found in seafood.⁶⁹

Other processes involved in oil and gas production also introduce chemical pollutants. Contaminants are present, for example, in drill cuttings, fragments of solid material that are removed from a well during the drilling process, and in drill muds, which are used to lubricate the well during the drilling process. The contaminants in these materials, including alkylphenols and PAHs, are toxic to marine life⁶⁰ causing defects in developing foetus, permanent and transmissible changes in genetic material and cancers.^{63,64} PAHs also accumulate in individuals and ecosystems, amplifying their toxicity higher up the food chain. To illustrate, accumulation of PAHs has been recorded in blue mussels even at low concentrations,⁶⁵ and contaminants found in waste material associated with drilling can adversely impact lobsters, affecting the growth, development, respiration and feeding rates of lobster larvae.⁶⁶ Mercury, one of the most toxic metals, is also present in fossil fuel reserves; when infrastructure is decommissioned it is released into the environment in the waste produced during extraction. Mercury builds up through the food chain with documented toxic effects on marine animals and humans via seafood.⁶⁷





AN APPRECIATION OF THE UK'S SEAS

INTRODUCTION

```
→ THE IMPACTS OF OFFSHORE OIL AND
GAS ON THE UK'S MARINE ENVIRONMENT
```

OUR FUTURE SEAS

CASE STUDIES: MARINE PROTECTED AREA

REFERENCES

SPECIES AND HABITAT CASE STUDIES

Harbour Porpoises

While harbour porpoises are the most abundant species of cetacean in UK waters²⁴⁸ and populations are thought to be stable,²⁴⁹ this species is highly endangered elsewhere²⁵⁰ and is very vulnerable to disturbance, pollution, and loss of food sources.

Oil and gas activities are a major contributor to the cumulative impacts on these small, energetic creatures, potentially leading them to starvation as they divert energy into responding to disturbances. Harbour porpoises are under additional pressure from pollutants,²⁵¹ many originating from the oil and gas industry,²⁵² that bioaccumulate and can also be passed onto young in their mothers' milk.²⁵³

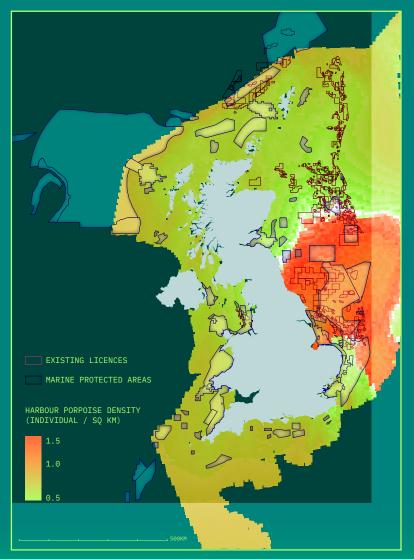
Seismic surveys in Scotland led to significant changes in harbour porpoise behaviour up to 25km from the survey⁸⁹ and construction noise led to porpoises moving up to 20km out of an area to avoid the disturbance.²⁵⁴ Survey and construction noise has been shown to reduce porpoises' capacity to detect prey effectively. A recent study of the impact of the construction of a new gas platform on the Dogger Bank showed major changes in the numbers and activity of porpoises that continued for months.²⁵⁵

Oil slicks on the surface also pose a serious challenge to porpoises as they must return to the surface every 5 minutes or so to breathe. Their blow holes can easily become contaminated with oil, toxic vapours, and other pollutants from the surface.²³¹ Their behaviour can also exacerbate pollution impacts because they may not move from their feeding ground and can continue to feed in highly polluted areas and ingest polluted prey.²⁵⁶ They can also experience further disturbance from oil spill clean-up activities and toxic effects from substances used to disperse oil.²⁵⁷

Even in the absence of a big spill, porpoises experience negative impacts from the chemicals used in the drilling process and are also released from historic activity when sites are decommissioned or otherwise disturbed. Studies have found that PCBs (now banned but previously widely used in offshore oil and gas and still being released from developments) are very likely to be passed to harbour porpoise calves as they feed from their mothers.²⁵³ The combination of contaminants passed to the calves were particularly potent as neurotoxins and likely to impact on the development of the juveniles.²⁵⁶

Because harbour porpoises are numerous and have an important ecological role,²⁵⁹ these multiple impacts do not just affect this fascinating creature but create a cascading effect on the whole ecosystem.

Figure 6. Overlay of harbour porpoise densities, SACs and oil and gas current and proposed sites



EXECUTIVE SUMMARY

AN APPRECIATION OF THE UK'S SEAS

INTRODUCTION

→ THE IMPACTS OF OFFSHORE OIL AND GAS ON THE UK'S MARINE ENVIRONMENT

OUR FUTURE SEAS

CASE STUDIES: MARINE PROTECTED AREA

REFERENCES

2.2 Habitat Loss

When oil rigs, gas platforms and their associated pipelines, cables and other infrastructure are built they cause direct habitat loss.²⁸ Many offshore installations, such as mobile offshore drilling units, can also be anchored to the seabed, resulting in areas of habitat loss and risk of further damage, i.e., if the anchors begin to drag during severe storms.⁷⁰

As the area lost to these structures appear relatively small, it has often been disregarded by developers and regulators. But habitat loss still occurs and is not confined to the immediate footprint of development but can extend at least 500 metres from the installation.⁷¹ This happens because construction and drilling create sedimentation,⁷² displacing mud and sand, which can form thick layers on the surrounding seabed. This sedimentation can smother habitat-building sea creatures and lead to the complete loss or major degradation of habitats.²² Habitat loss also happens due to pollution. Oil pollution, for instance, can lead to large-scale and long-term habitat loss, and drill cuttings and other chemical pollutants can impact habitat-building organisms like mussels, degrading the diverse habitats they create.

Habitat loss due to oil and gas infrastructure is always significant but is of special concern when it impacts Marine Protected Areas, rare habitats or species, or vulnerable marine ecosystems. The deep sponge communities of the Faroe-Shetland Sponge Belt MPA are a case in point. This habitat is currently assessed as in unfavourable condition⁷³ – the technical term for its conservation objection objectives not being met– and efforts should be underway to recover it. Yet hydrocarbon exploration and extraction are already underway, and further sites are currently being made available in areas of this habitat or nearby, including the huge Rosebank and Cambo oil fields.

Both fields would require pipelines and other infrastructure in the MPA, putting the sponge communities at risk. There is already clear evidence of the complete loss of some sponge habitats and lack of recovery after drilling in the Laggan Field, which is in the middle of the protected area.⁷⁴

The Rosebank and Cambo oil fields would require pipelines and other infrastructure in the Marine Protected Area, putting the sponge communities at risk.

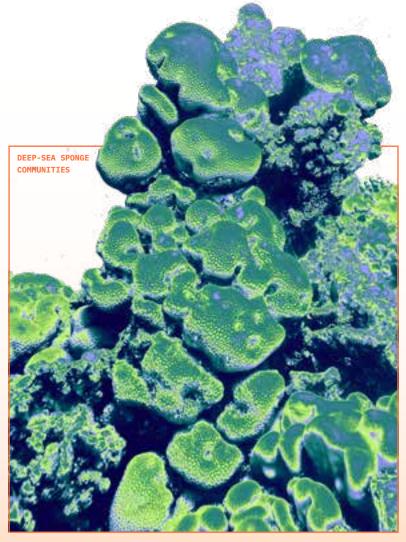
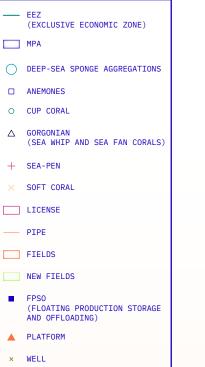
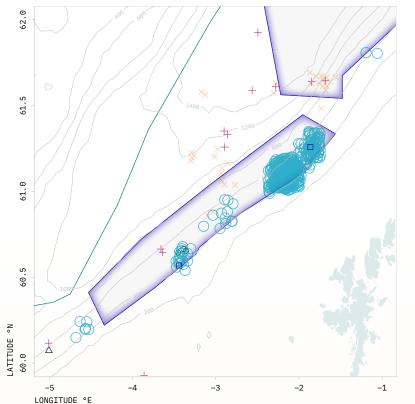


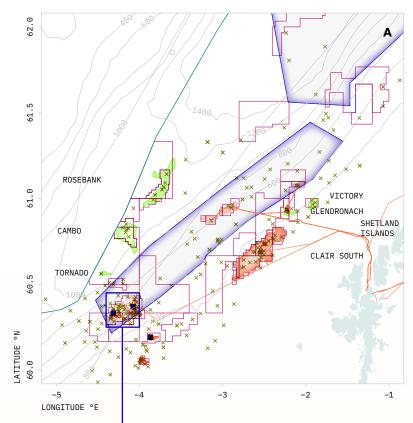
Figure 7. Overlap between protected marine areas and oil and gas drilling

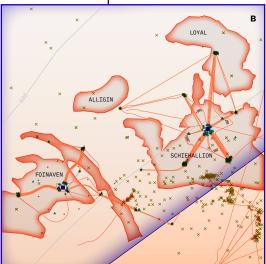


- ANCHOR
- ▲ SUB-SEA INFRASTRUCTURE



ABOVE Deep sea sponge aggregations in the Faroe Shetland sponge belt.





ABOVE

Map showing the Cambo, Rosebank and other oil and gas fields west of Shetland and their overlap with the Faroe-Shetland sponge belt marine protected area.

LEFT

Detail of producing fields and their infrastructure in the Faroe Shetland sponge belt.

EXECUTIVE SUMMARY

AN APPRECIATION OF THE UK'S SEAS

INTRODUCTION

→ THE IMPACTS OF OFFSHORE OIL AND GAS ON THE UK'S MARINE ENVIRONMENT

OUR FUTURE SEAS

CASE STUDIES: MARINE PROTECTED AREA

REFERENCES

2.3 Noise

The offshore oil and gas industries are a major source of ocean noise,⁷⁵ the impacts of which are often downplayed or underestimated but have serious impacts on UK ecosystems.

A building cacophony of marine noise (dubbed the "anthropophony")⁷⁶ from the thrum of boat engines through to underwater explosions, hugely impacts marine life.⁷⁷ Similar to other marine noise pollution, it is transboundary and cumulative in its impacts.⁷⁸ The extent and duration of the impact of the noise associated with oil and gas is difficult to measure, but it affects entire ecosystems and future generations of marine animals.⁷⁹

Of particular concern are the seismic airgun surveys carried out to find oil and gas resources, which are among the loudest anthropogenic sounds.⁸² These are much more intrusive than those used for other marine developments, such as windfarms.⁸⁰ They involve intense sound impulses⁸¹ that can be detected 4000km away.⁸³

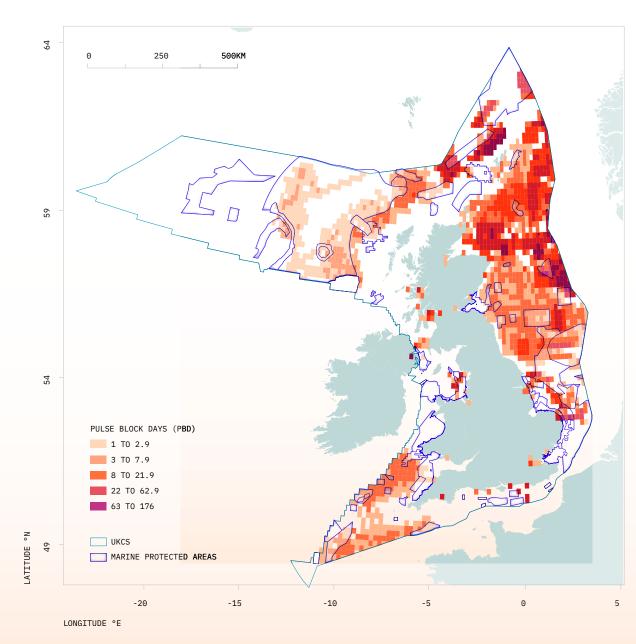
Behaviour-altering noise extends over thousands of square kilometres around every seismic survey.⁸⁴

For marine mammals, this can mean direct physical impacts, including hearing loss in bottlenose dolphins⁸⁵ which has serious implications for animals highly dependent on sound,⁸⁶ or in extreme cases, death.⁸⁷ It can cause them to reduce the echolocation they use for communication,¹⁶ leave good feeding areas,⁸⁸ reduce hunting activity⁸⁹ and put precious energy into moving long distances to avoid the noise, diverting that energy from investing in producing young and therefore impacting future generations too.⁹⁰

Large-scale analyses of UK seismic surveys have shown decreases in marine mammal sightings following seismic activity, with harbour porpoises and sperm whales showing the greatest sensitivity.^{91,92} Minke whales have also demonstrated avoidance behaviour⁹² and humpback whales changed their behaviour and avoid seismic activity, with a distance of up to 12km.⁹⁴ Seismic sound can change important migratory behaviours so that marine mammals find themselves in the wrong place at the wrong time and miss opportunities to feed or breed Bottlenose dolphins, for example, switched from their normal fish diet to feeding on seabed sponges⁸⁵ to avoid seismic noise. The smaller a marine mammal is, the more delicate the balance between energy derived from food and the energy needed to survive. For example, adding unnecessary detours into a harbour porpoise's daily life can have significant consequences, including increasing the risk of starvation.⁹⁵

While older research has given an understanding of the importance of noise to whales and dolphins, the impact of anthropogenic noise on other marine life is only just being understood/researched.⁷⁵ For example, there is emerging research on the importance of hearing in turtles and the potential for impacts by seismic surveys and other marine noise.⁹⁶ Invertebrates can also be affected; for example, scallop larvae showed major fatal deformities following seismic impacts⁹⁷ and giant squid were found to have damage to tissue, organs, and their important sensing statoliths.⁹⁸ Negative effects linked to seismic sound have also been revealed from studies on crabs, cuttlefish,⁹⁹ lobsters,¹⁰⁰ mussels, octopus,¹⁰¹ squid⁹⁸ and many other species and limited recovery from the effects was recorded a year after the seismic impact.¹⁰⁰

The noise associated with seismic surveys also impacts fish and fisheries. Fishers are often concerned and report low catches following seismic surveys, which have also been confirmed in studies.¹⁰²⁻¹⁰⁸ Research has shown, for instance, a stress response in North Sea Atlantic cod,^{102,103} with impacts lasting for weeks. Catch rates of Atlantic cod also decreased during, and for at least 5 days after, a seismic survey.¹⁰⁴ Studies have shown negative impacts from seismic surveys on many other commercially important fish, including haddock,¹⁰⁵ blue whiting,¹⁰⁶ saithe¹⁰² and sand eel species.^{107,108} The impacts have included stress responses, behaviour change, permanent defects in fish larvae, reduction in the capacity of fish to breed successfully, and the life expectancy of individual fish.



New analysis by Uplift (Figure 8) highlights how the frequency and intensity of noise pollution associated with oil and gas seismic surveys are high throughout UK waters and even some of our Marine Protected Areas are subject to excessive noise for long periods.

Once offshore oil and gas reserves have been identified, further noise pollution is associated with the construction and drilling of exploration wells, as well as the installation and removal of the infrastructure at the end of its life.²⁸ The main impacts associated with construction are the noises related to drilling and piling for foundations and disturbance associated with a higher level of shipping and the movement of equipment. This type of noise causes changes in communication behaviour in dolphins and other marine mammal species. Construction noise cause harbour porpoise to be displaced by around 20km.^{109,110}

Underwater sound is generated from production platforms and operational activities, including drilling, vessel traffic and pipeline laying. Where the drilling rig or production platform relies on support and supply from other standby and supply vessels, these are often equipped with dynamically positioned thrusters and powerful engines and therefore contribute towards the overall noise level of drilling and production activities.¹¹¹ Oil and gas development and operation inevitably result in an overall increase in marine noise in the immediate area but over much wider areas too.

Figure 8. Map showing where showing the intensity of seismic activity from oil and gas exploration in UK seas Seismic Noise is displayed as pulse block days (PBD): the number of days between 2015-2020 where a noisy activity occurred in an area. Analysis: Uplift and Zoological Society of London. Data: JNCC (2022)

EXECUTIVE SUMMARY

AN APPRECIATION OF THE UK'S SEAS

INTRODUCTION

→ THE IMPACTS OF OFFSHORE OIL AND GAS ON THE UK'S MARINE ENVIRONMENT

OUR FUTURE SEAS

```
CASE STUDIES: MARINE PROTECTED AREA
```

REFERENCES

2.4 Legacy

Aside from the massive long-term consequences of burning fossil fuel reserves, and the emissions, leaks and other pollutants released in the production process, there is a problem with the disposal of the extensive infrastructure left behind when production ceases. The disposal of offshore oil and gas infrastructure is another source of disturbance¹¹² and additional marine¹¹³ and air pollution.¹¹⁴

The lifecycle of a typical oil or gas installation can be well more than 25 years,²³ after which these substantial and often still polluting installations must be removed from the marine environment to avoid further issues.

Long-buried toxic chemicals produced in the drilling and extraction process can be released as sediments are disturbed.¹¹³ Naturally occurring radioactive materials from the petroleum reserves can build up within pipelines and other infrastructure, which can then also be released in problematic concentrations.¹¹³ Further marine noise and disturbance is also created and there are ecological and logistical challenges to removing the large quantities of marine life that may have colonised the structure over decades.^{115,116}

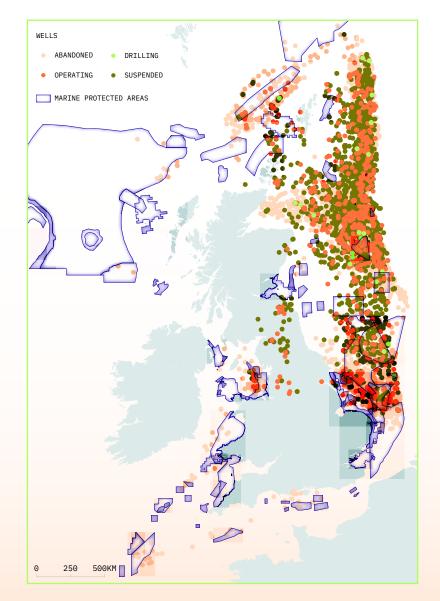
Before 1995, oil and gas infrastructure was disposed of – dumped – at sea.¹¹⁷ This changed after the high-profile case of the Shell Brent Spar oil storage installation. Originally approved for disposal in the deep sea, it was eventually dismantled, and its parts recycled onshore after intense media coverage and political debate.¹¹⁸ Since 1998, the dumping or abandoning of all or part of offshore installations has been prohibited.¹¹⁹

While there is an ongoing debate about the pros and cons of decommissioning, in particular, over the loss of species that colonise offshore structures,^{120,121} this infrastructure represents a major modification of the seabed and the loss of natural habitats and species. It also creates a long-term pollution issue associated with contaminated sediments, radioactive elements¹¹³ and other toxic substances, which can accumulate up the food chain and potentially contaminate seafood.^{113,122} Additional toxic chemicals are also used in decommissioning, including the cement used to plug abandoned wells (which often fail, leading to ongoing seepage of contaminants).¹²³

If the UK government is serious about protecting and restoring the UK's marine environment, then the best option for our seas is to avoid the high costs¹²⁴ and additional issues associated with decommissioning by ceasing to approve new installations in the first place.

Figure 9. Map of boreholes from oil and gas drilling around the UK

Uplift analysis of North Sea Transition Authority Data



EXECUTIVE SUMMARY

AN APPRECIATION OF THE UK'S SEAS

INTRODUCTION

→ THE IMPACTS OF OFFSHORE OIL AND GAS ON THE UK'S MARINE ENVIRONMENT

OUR FUTURE SEAS

CASE STUDIES: MARINE PROTECTED AREA

REFERENCES

SPECIES AND HABITAT CASE STUDIES

Ocean Quahog Aggregations

Ocean quahogs are remarkable long-lived climate change sentinels and a priority species for conservation²⁷⁸ and the designation of Marine Protected Areas^{279–282} but they are under threat from existing²⁸³ and new offshore oil and gas developments²⁸⁴ leading to habitat loss and accumulating contamination.²⁸⁵

These thick-shelled bivalve molluscs are found in sandy and gravelly seabeds down to around 500 metres²⁸⁶ and are best known for their remarkable longevity.²⁸⁷ One Icelandic specimen was 507 years old, making them the longest-lived non-colonial animal. Centuries-old individuals have been regularly recorded from UK waters.²⁸⁸ Their great age, and the fact that they lay down annual growth rings which provide information about the environment in which they were living, makes them extremely useful in the study of environmental history^{289,290} and the science of climate change.^{291,292} They are also used as indicators of environmental health, for example, both providing information about accumulating toxins like heavy metals through the concentrations in their shells and flesh²⁸⁵ and their preference for less contaminated sediment.²⁹³

Their slow growth, time taken to reach maturity and longevity all contribute to making this species vulnerable to anthropogenic impacts²⁸⁶ and it may take decades or even centuries for populations to recover.

They are an OSPAR threatened or declining species²⁹⁴ and a 'feature of conservation interest' for Marine Conservation Zone designation in UK waters²⁷⁹ and are critically endangered in the Baltic Sea.²⁵⁰ The ocean quahog can occur in very low densities but also forms dense beds where there may be hundreds within a square metre and the North Sea has some of the highest densities recorded in the world.²⁹⁵ The ocean quahog is a northern species at the southern-most extent of its range in the mid-North Sea and not extending all the way south and is therefore sensitive to temperature increases associated with climate change.²⁹⁶

The quahog has an important role in the productivity of sand and gravel ecosystems and is also an important food for cod²⁹⁷ and other species. It is vulnerable to the chemical pollution associated with the offshore oil and gas industry and given its long lifespan, is particularly susceptible to persistent and accumulating pollutants such as PAHs and heavy metals.²⁸⁵ Noise impacts have not been studied in the ocean quahog

but evidence for impacts of seismic survey sound on other bivalves⁹⁷ highlights the potential for major development impacts.

Risks to ocean quahog aggregations have been highlighted in several MPAs with offshore oil and gas activity, including the Faroe-Shetland Sponge Belt MPA²⁹⁸ and the North-east Faroe-Shetland Channel MPA where quahogs were surveyed within 50 metres of the hydrocarbon infrastructure.²⁶³

Figure 10. Offshore UK oil & gas extraction impacts of Ocean Quahogs



Quahogs live a remarkably long time: one was found to be 507 years old. They are important for the productivity of sand and gravel ecosystems and as a food source for commercially important atlantic cod.



IN DEEP WATER

CONTENTS

EXECUTIVE SUMMARY

AN APPRECIATION OF THE UK'S SEAS

INTRODUCTION

→ THE IMPACTS OF OFFSHORE OIL AND GAS ON THE UK'S MARINE ENVIRONMENT

OUR FUTURE SEAS

CASE STUDIES: MARINE PROTECTED AREA

REFERENCES

2.5 A Combination of Effects

The cumulative impacts of offshore oil and gas are particularly important to consider. This refers both to the combination of negative impacts of an individual development, which can impact the same species and habitats in multiple ways throughout the process, and how all the impacts of offshore oil and gas combined with other past, current, and future pressures on the marine environment, exacerbating the overall effects.¹²⁵

A key challenge with cumulative impacts is that they are difficult to attribute, measure and monitor over time and therefore very difficult to mitigate.^{126,127} They are also often underestimated.

It is important to note that impacts from pollution, habitat loss and noise from oil and gas developments are also exacerbated by the added pressures of climate change,¹²⁸ particularly increasing sea

temperatures and changes in ocean chemistry.¹²⁹ For instance, as sea temperatures rise, oxygen levels can fall, which can make cold-water coral reefs more vulnerable to the effects of ocean acidification.¹³⁰ This can lead to the hard skeletons of the coral colonies weakening and becoming more susceptible to damage by development activities and less resilient to the impacts of pollution.¹²⁸ Ocean acidification is also increasing the toxicity of heavy metal pollutants and amplifying their impact on marine organisms.¹³¹

It is important to see the impacts of new oil and gas developments in the context both of existing projects and of all the other impacts on our marine environment. A more holistic approach to assessing and mitigating the cumulative impacts of offshore developments is urgently needed.¹³²

EXECUTIVE SUMMARY

AN APPRECIATION OF THE UK'S SEAS

INTRODUCTION

→ THE IMPACTS OF OFFSHORE OIL AND GAS ON THE UK'S MARINE ENVIRONMENT

OUR FUTURE SEAS

CASE STUDIES: MARINE PROTECTED AREA

REFERENCES

SPECIES AND HABITAT CASE STUDIES

Deep-Sea Sponge Communities

Deep-sea sponge communities are colourful, diverse and with highly varied shapes and textures they create deep-sea biodiversity hotspots²⁶⁰ and important fish nursery grounds.²² However, oil and gas impacts are leading to the loss of this habitat and serious degradation that will take decades if not centuries to recover.²²

Sponge communities provide diverse ecosystem services²⁶¹ and they play an important role in the cycling of nutrients.²⁶² Up to 50 species of sponges are found in the sponge aggregations of the North-East Faroe-Shetland Channel MPA263 and these structurally diverse habitats provide homes for many other species including brittlestars, brachiopod (rare two-shelled animals unrelated to molluscs), squat lobsters and tube-building worms.²⁶⁴

Deep-sea sponge communities are recognised as Vulnerable Marine Ecosystems^{265,266} and an OSPAR threatened/declining habitat.²²² These little-known habitats are only just beginning to be understood by scientists and newly discovered sponges and their associated bacteria have yielded novel pharmaceutical compounds.²⁶⁷ But anthropogenic pressures, including those associated with offshore oil and gas, and exacerbated by climate impacts, are expected to deplete these species and impact the potency of the valuable compounds they produce.²⁶⁸

Sponge communities are particularly vulnerable to direct habitat loss as a result of drilling activities,²⁶⁹ with studies showing complete loss of the habitat within 200 metres of drilling.⁷⁴ The sponges are smothered completely and die or are partially covered in sediment, hindering filtration and respiration,²⁷⁰ or survive in an impaired state.²² Those areas covered in drill cuttings may not show any recovery at all after 10 years.⁷⁴ If particularly damaging drill fluids are used (synthetic or oil based) then impacts to sponge habitats can be detected up to a kilometre away.²²⁷ Oil-based drill fluids have largely been phased out in UK waters, as a result of OSPAR recommendations, but their impacts have been serious and widespread.²⁷¹Sponge habitats are at risk from the proposed Cambo and Rosebank oil fields, with pipelines planned to run through prime sponge areas.^{272,273}

Because sponges take in substances from the surrounding water both as dissolved matter and as particles, they accumulate the toxins produced and can act as a monitoring species, highlighting when high levels have been reached.²⁷⁴ Some sponges are relatively resilient to oil pollution²⁷⁵ while oil has impacted others' membranes. Impairment of reproduction and settlement have also been reported²⁷⁵ and oil pollution can also impact the capacity of sponges to sequester carbon.²⁷⁶ Important sponge species in these communities like *Geodia* are also susceptible to sea temperature increases associated with climate change.²⁷⁷

Figure 12. Offshore UK oil & gas activity impacts on deep-sea sponge communities



Sponges create biodiversity hotspots. As filter feeders, they are particularly vulnerable to smothering from oil & gas drilling, which reduces their important capacity to lock-in carbon.

EXECUTIVE SUMMARY

AN APPRECIATION OF THE UK'S SEAS

INTRODUCTION

```
→ THE IMPACTS OF OFFSHORE OIL AND
GAS ON THE UK'S MARINE ENVIRONMENT
```

OUR FUTURE SEAS

CASE STUDIES: MARINE PROTECTED AREA

REFERENCES

2.6 Impact on Most Valuable and Protected Areas

Today, offshore oil and gas development is threatening some of the UK's flagship marine conservation initiatives and undermining decades of progress in marine protection, as well as the efforts of thousands of stakeholders and specialists.

Marine Protected Areas are places in the sea that are protected from damaging activities for the primary benefit of biodiversity and are increasingly seen as an essential part of UK and global marine conservation efforts.¹³³

Evidence from the UK and around the world has shown how highly protected and effectively managed marine areas can boost biodiversity over a much larger area, support sustainable fisheries,¹³⁴ enhance community well-being,¹³⁵ offer improved resilience to climate change¹³⁶ and deliver other important services which benefit people and the wider environment. An effective MPA can also provide a haven for breeding and feeding fish and shellfish, which can boost catches in adjacent areas and ensure the long-term sustainability of fisheries.¹³⁷ A well-protected MPA also safeguards and enhances the whole suite of ecosystem services that the sea provides and on which we depend. They also provide reference sites which help scientists understand how a healthy ecosystem works.

Domestic and international climate action targets are driving larger areas and more effective protection for marine environments, including the goal to effectively protect 30% of seas by 2030, enshrined in the recently agreed Kunming-Montreal agreement.¹³⁸

The UK has 374 MPAs¹³⁹ ranging from a few small highly protected areas where all fishing and development is banned to MPAs that presently have little additional protection from harmful activities, however, the management of MPAs is improving. In 2022 damaging bottom trawling fishing was banned in four key MPAs, including the Dogger Bank Special Area of Conservation,¹⁴⁴ offering the ecosystems more meaningful protection from harm, and a legal challenge by Oceana, a non-profit ocean conservation organisation, has forced the government to commit to managing all bottom towed fishing gear by 2024. Work is also underway to designate new Highly Protected Marine Areas in English¹⁴⁵ and Scottish waters,¹⁴⁶ offering much more effective protection. Many organisations, including Oceana, the Marine Conservation Society and Rewilding Britain,¹⁴⁷ are advocating for 30% of UK waters to be classed as Highly Protected Marine Areas by 2030.

This valuable and growing network of UK MPAs, however, is threatened by oil and gas development. Existing offshore oil and gas developments occur within or near many of our most important sites,¹⁴³ and new licences are now being issued that will encroach on protected areas.

Analysis by Uplift shows that in the latest offshore oil and gas licensing round¹⁴⁰ 352, or well over a third of the nearly 900 locations being offered for development, fall within or overlap with designated MPAs. 166 of the sites are fully within a protected zone. This is despite international practice in Marine Protected Area management clearly stating that oil and gas extraction and other forms of offshore mining are incompatible with effective MPAs.^{141,142}

352 of 900

In the latest offshore oil and gas licensing round well over a third of the nearly 900 locations being offered for development, fall within or overlap with protected areas of the uk's sea.

166

of the sites fall fully within a protected area.

XX

 \boxtimes

XXX

XXX

CONTENTS	arv
EXECUTIVE SUMMARY	ass
	cor
AN APPRECIATION OF THE UK'S SEAS	intu
	ma
INTRODUCTION	ran
	larg
→ THE IMPACTS OF OFFSHORE OIL AND	put
GAS ON THE UK'S MARINE ENVIRONMENT	act
OUR FUTURE SEAS	The
	fulf
CASE STUDIES: MARINE PROTECTED AREA	Thi

REFERENCES

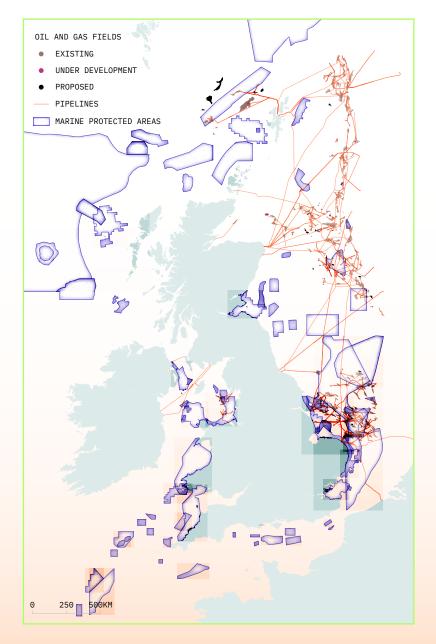
Given the noise, disturbance, pollution, and long-term disposal issues associated with offshore oil and gas, and it is an understatement to say continuing to licence developments within the UK's MPAs is counter-intuitive. Inappropriate industrial activity within MPAs is seen as a major impediment to their effective function,¹⁴⁸⁻¹⁴⁹ and it limits the huge range of benefits to marine users and the wider environment. It is also largely unpopular with the public; in a recent survey, members of the public highlighted oil and gas extraction as one of the least compatible activities for a Marine Protected Area.¹⁵⁰

The siting of MPAs and HPMAs is also critical to ensure that they fulfil their principal purpose of allowing the recovery of biodiversity. This means creating an ecologically coherent network of areas)^{145,146} that are not adversely impacted by offshore oil and gas and locating protected areas away from oil and gas infrastructure. Inner Silver Pit South, for example, is a candidate to become a Highly Protected Marine Area¹⁵² to protect blue mussel reefs, ross worm reefs and important foraging areas for seals, cetaceans and seabirds.¹⁵² While the outlined marine protected area is free from any oil and gas proposals,¹⁴⁰ the site is surrounded by new licensing blocks. To position one of the UK's flagship marine protection sites amid the pollution, habitat loss and disturbance of new and existing offshore oil and gas developments, which could be in operation for decades to come, risks undermining the concept of HPMAs completely.

A related risk is the impact of oil and gas development on marine and coastal habitat restoration projects, which are becoming more common in MPAs. Expensive and high-profile projects around the UK coast are seeing biodiverse and potentially carbon-storing habitats like seagrass meadows¹⁵³ and oyster reefs¹⁵⁴ being restored after decades of decline.¹⁵⁵ Most projects are coastal and are therefore at most risk from oil and gas infrastructure where it comes to shore, as well as from catastrophic oil spills.

Considering these risks, in the case of offshore oil and gas, the best way to ensure the integrity of the UK's existing network of Marine Protected Areas would be to cease offshore oil and gas approval and licensing completely throughout UK seas and examine the ongoing impacts from existing oil and gas extraction within Marine Protected Areas very carefully.

Figure 13. Location of Marine Protected Areas, oil and gas fields and pipelines



EXECUTIVE SUMMARY

AN APPRECIATION OF THE UK'S SEAS

INTRODUCTION

→ THE IMPACTS OF OFFSHORE OIL AND GAS ON THE UK'S MARINE ENVIRONMENT

OUR FUTURE SEAS

CASE STUDIES: MARINE PROTECTED AREA

REFERENCES

2.7 Risk to Blue Carbon: An Emerging Climate Solution

Healthy seas play a critical role in climate action¹⁸. The capacity for marine species and habitats to capture and store carbon and help curb climate change is threatened by the impacts of offshore oil and gas, and by the climate impacts they exacerbate.¹⁵⁶

In 2022 the UK Climate Change Committee recommended that the UK strengthen marine protection and restoration, and support efforts to sustainably manage marine and coastal ecosystems, "giving due consideration to their carbon value".¹⁵⁷

The impacts of offshore oil and gas must also now be carefully considered from a blue carbon perspective.

The concept of blue carbon has only gained mainstream attention in the past decade,¹⁵⁸ and the importance of carbon laid down in marine sediments and captured by marine species and habitats is now recognised as a leading nature-based solution for climate change.^{159,160}

Currently, the best known and most comprehensively studied blue carbon habitats occurring in the UK are seagrasses and saltmarshes and are now under consideration to become the first marine habitats to be included in the UK national greenhouse gas inventory.¹⁶¹ Marine algae, such as kelp forests can also play a role in carbon sequestration, although research on this is still developing.¹⁶² In future, the protection and enhancement of these habitats will not just be important to conservation¹⁶³ but also relevant to international emissions reporting and compliance with domestic and international emissions reduction targets.^{164–166}

Saltmarshes and seagrass beds are both coastal habitats, so are most at risk from large accidental oil spills which make landfall¹⁶⁷ or from habitat loss associated with bringing oil and gas to shore, such as pipelines, refineries and port infrastructure.¹⁶⁸ Seagrass meadows around the UK have been much depleted by human activities over the past century^{155,169} and are also at risk from extreme heat events¹⁷⁰ which are made more likely and more severe by climate change.

In terms of total carbon accumulation, it is marine sediments that have the greatest capacity. Extensive work has been done in Scotland^{171,172} and further south in the English North Sea¹⁷³ that has shown the importance of offshore sediments¹⁵⁷ in storing carbon. One of the threats to blue carbon habitats is fishing using trawls and dredges, but this damage is beginning to be addressed in some of the UK's MPAs, i.e., the new fishing restrictions recently introduced on the Dogger Bank.¹⁴⁴

The impacts of offshore oil and gas must also now be carefully considered from a blue carbon perspective.¹⁷³ Blue carbon habitats can be lost directly when they occur in the development footprint of an oil and gas project or are impacted by a major oil incident. They are also at risk from smothering and long-term contamination by wastes and toxins released during operation.

Blue carbon is also stored in marine animals, and recent studies have highlighted how large fish¹⁷⁴ and marine mammals¹⁷⁵ which die naturally and sink to the bottom of deep-sea areas, can be a vital carbon store. This work is still developing, and it is unlikely that this blue carbon will be included in inventories in the near future,¹⁷⁶ but it highlights the complexity of nature-based climate solutions and the importance of healthy ecosystems.

As we have seen, the pollution and disturbance associated with offshore oil and gas can impact marine mammals, including some of our biggest animals such as sei and fin whales, which forage in, and migrate through, some areas of very high oil and gas activity. While these oil and gas impacts rarely kill whales and large fish outright, they do reduce their capacity to successfully reproduce. Increased climate change impacts^{177,178} will also reduce future populations and the overall carbon that will ultimately be stored in the deep sea.

While blue carbon science is still developing and impacts on blue carbon reserves have yet to be officially accounted for, it is clear that offshore oil and gas is already impacting blue carbon in countless ways, making the case for it to be a key consideration in future licensing decisions.

EXECUTIVE SUMMARY

AN APPRECIATION OF THE UK'S SEAS

INTRODUCTION

→ THE IMPACTS OF OFFSHORE OIL AND GAS ON THE UK'S MARINE ENVIRONMENT

OUR FUTURE SEAS

CASE STUDIES: MARINE PROTECTED AREA

REFERENCES

2.8 Climate Change Impact on Marine Ecosystems

Perhaps the most obvious and gravest impact that continued oil and gas production and use is having on the UK's seas¹⁷⁹ is its central role in driving climate change. The wide-ranging and long-term impacts on marine ecosystems are already visible, and research shows these are expected to accelerate.¹²⁸

Increasing average sea temperatures are already impacting the distribution of UK species and habitats, with colder water species disappearing and warmer water species moving in.¹⁸⁰ Modelling using a medium emissions scenario predicted the loss of horse mussel reef habitat, a biodiversity hotspot,⁵⁰ from UK waters by 2080.¹⁸¹ Additionally, the northern sea fan, the northern stone crab and the deeplet sea anemone have also been identified as vulnerable to rising temperatures.¹⁸²

Climate change is driving changes in the seasonality, diversity, and abundance of plankton in the waters of the UK,¹⁸³ with a knock on effects on whole ecosystems. Phytoplankton (plants) or zooplankton (animals), are at the base of marine food webs, and climate-driven changes to their distribution can have knock-on effects throughout the food web. Substantial changes are already being documented; For example, zooplankton distribution is moving north by 200 to 250km per decade.¹⁸³ And the copepod *Calanus finmarchicus*, which is the favoured prey of many fish species, has been declining in the North Sea, while a similar species *Calanus helgolandicus* has been increasing.^{183,184} Climate impacts on their plankton prey are also thought to be a factor in the changing distributions and population dynamics of cod.¹⁸⁵

Warmer water species of cetacean like striped dolphin, short-beaked common dolphin, and Cuvier's beaked whale appear to be extending their ranges north and colder water species like the white-beaked dolphin may be experiencing a contraction in range.¹⁸⁶ There are also human health implications for increased sea temperatures; the disease-causing bacteria *Vibrio* showed a significant increase in the North Sea between 1958 and 2011.¹⁸⁷ Increasing seawater temperature could also lead to more harmful algal blooms (HARs) which can contaminate seafood,¹⁸³ with evidence of this from a major marine heatwave off Alaska in 2016.¹⁸⁶ There is also evidence for changes in vital nutrient cycling functions and primary production, which is the very basis of marine food chains.¹²⁸

Oxygen dissolved in seawater is essential for marine life but climate change and other human impacts have led to its decline in the ocean since the 1960s¹⁸⁹ and it is expected to continue to decrease in UK waters as sea temperatures rise.¹⁹⁰ Oxygen deficiency is increasingly being recorded in the North Sea in late summer, in part because of climate change.¹⁹⁰ Oxygen depletion impacts all aspects of marine life and, in extreme cases results in death. It reduces the survival, growth, and the reproduction of marine animals and plants and can change their behaviour.¹⁹⁰

Marine heat waves are intensifying and becoming more frequent¹⁹¹ and can have serious and irreversible impacts on marine life.^{191,192} They can impact blue carbon habitats, wiping out areas of seagrass where the high temperatures have been sustained for too long.¹⁷⁰ Marine heat waves are reaching deeper waters¹⁸⁸ and impacting a wide range of species and habitats, including sponges.¹⁹³



EXECUTIVE SUMMARY

AN APPRECIATION OF THE UK'S SEAS

INTRODUCTION

→ THE IMPACTS OF OFFSHORE OIL AND GAS ON THE UK'S MARINE ENVIRONMENT

OUR FUTURE SEAS

CASE STUDIES: MARINE PROTECTED AREA

REFERENCES



As atmospheric concentrations of carbon dioxide increase, so does the concentration of carbon dioxide dissolved in the ocean, leading to the ocean becoming increasingly acidic. The pH of the world's ocean has decreased by 0.1 since 1850 and is predicted to decrease by 0.3 by 2100.¹²⁸ This and other chemical changes are impacting species and ecosystems, with consequences for the large proportion of marine species that lay down hard skeletons.

There is already evidence of acidification impacts in UK waters. A study of planktonic marine snails in Scottish waters has shown shell damage that correlated with changes in ocean chemistry.¹⁹⁴ Habitats that depend on species with shells, such as oyster reefs, blue mussel beds, horse mussel reefs and maerl beds are thought to be particularly at risk from ocean acidification.¹⁹⁵ The deep-water coral *Lophelia pertusa*, present in UK waters, is expected to be increasingly vulnerable to ocean acidification and by 2060 it has been predicted that around 85% of UK cold-water corals could be exposed to corrosive waters.¹³⁰

Climate change is also causing ice caps to melt and sea levels to rise which is particularly problematic for blue carbon-storing coastal habitats, like saltmarshes and seagrasses meadows which are suffering from coastal squeeze – habitat loss from encroaching sea levels on one side and expanding coastal development on the other.¹⁵⁶ UK weather patterns and sea conditions are also changing, including the frequency of storms.¹⁹⁶

These changing conditions are expected to put increasing pressure on offshore infrastructure and could lead to more issues around both routine and catastrophic pollution from accidents like oil spills.

As an example, modelling of increases in wave height¹⁹⁷ showed a heightened risk to oil tankers. Another study highlighted how increased extremities in weather could make offshore structures more vulnerable to incidents impacting the environment.¹⁹⁸

EXECUTIVE SUMMARY

AN APPRECIATION OF THE UK'S SEAS

INTRODUCTION

÷	THE	IMF	PACTS	5 OF (OFFSHOR	OIL	AND
	GAS	ON	THE	UK'S	MARINE	ENVI	RONMENT

OUR FUTURE SEAS

CASE STUDIES: MARINE PROTECTED AREA

REFERENCES

2.9 Perpetuating Plastic Pollution

Offshore oil and gas are also making a major contribution to the ocean plastics crisis. The impacts of ubiquitous marine litter and specifically plastic pollution have been a big focus for ocean conservation in recent years^{199,200} and plastics production is a major source of greenhouse gas emissions.²⁰¹ While the link is not always obvious, there are two main ways in which the offshore oil and gas industry contributes to plastic pollution, 1) microplastics used in offshore oil and gas industry products.

Firstly, microplastics are used in the offshore oil and gas industry in substances such as demulsifiers and corrosion inhibitors which are discharged into the marine environment.²⁰² It has been estimated that in 2016 over 100 tons of microplastics were released into the North Sea by oil and gas operations;²⁰³ and studies of sediments and marine creatures near installations have shown significantly higher levels of microplastics than elsewhere.²⁰⁴

Plastics are impacting some of our most precious habitats; research showed that 11% of marine creatures' samples from the East Mingulay Marine Protected Area in the Hebrides have ingested microplastics.²⁰⁵ Plastic ingestion causes a wide range of negative impacts on species, from a reduction in energy reserves²⁰⁶ to death.²⁰⁷ There is still a lack of research and thus understanding of the impact of plastic pollution on ecosystems, however, concerns remain about the effect of plastics on blue carbon capacity²⁰⁸ and other ecosystem services, including the contamination of seafood and the associated public health risks.²⁰⁹

Secondly, plastics are manufactured from oil and gas industry products and the industries are very closely linked.²¹⁰ It has been widely reported that oil and gas companies are increasingly promoting the use of their products in the plastics industry and investing in petrochemical infrastructure as demand reduces for transport and heating fuel.^{211,212} Despite increasing national and international commitments to reduce plastic waste and to promote the reuse and recycling of plastics, commercial use of single-use plastics continues to grow in many sectors²¹³ and investment in the petrochemicals industry is growing.²¹⁴ To illustrate, Shell's revenue in 2019 included 3.9% from petrochemicals, which increased to 6.5% in 2020 ²¹⁵. By 2030 the petrochemical industry is forecast to account for more than a third of the projected growth in oil demand.²¹⁶ This focus on increasing the production of plastic from fossil fuels rather than recycling existing materials or developing reusable options has grave implications for the sea and is fuelling the growing marine litter and plastic pollution crisis in UK waters and internationally.²⁰¹



IN DEEP WATER

CONTENTS

EXECUTIVE SUMMARY

AN APPRECIATION OF THE UK'S SEAS

INTRODUCTION

→ THE IMPACTS OF OFFSHORE OIL AND GAS ON THE UK'S MARINE ENVIRONMENT

OUR FUTURE SEAS

CASE STUDIES: MARINE PROTECTED AREA

REFERENCES

2.10 Challenges Around Regulation and Management

The challenges facing the UK's seas outlined in this report underline the importance of having robust environmental safeguards and regulations that are properly implemented.

The UK has a good framework of environmental protection, which should ensure that new developments do not adversely impact marine species and habitats. However, analysis carried out for this report of the latest Offshore Energy Strategic Environmental Assessment,²¹⁷ (an assessment of whether the environmental impacts of the government's offshore energy plans outweigh the benefits), highlighted a wide range of short-comings around offshore oil and gas regulations. This indicates that environmental regulations are not necessarily offering the protection they should.

There is strong evidence that oil and gas companies are conducting poor quality environmental impact assessments (EIAs), when assessing offshore oil and gas developments.²¹⁹

EIAs should flag up environmental risks and ensure there will be no adverse effects on MPAs or the wider environment,²¹⁸ however there is a lack of high quality EIAs with meaningful and effectively implemented mitigation measures of direct impacts.²²⁰

There is strong evidence that oil and gas companies are conducting poor quality environmental impact assessments (EIAs), when assessing offshore oil and gas developments.

A recent review recommended improvements in the detail provided in environmental statements on pollution, waste and greenhouse gas emissions, and the integration of a higher standard of effective mitigation methods. The need for a more consistent approach on assessing cumulative impacts was also highlighted, acknowledging the rising number of developments, and increasing threats to our marine life. International work has also highlighted the particular challenges around carrying out effective EIAs in deep sea environments,²²¹ which increases the risk of increased impacts from oil developments (a good example of this is the challenges of oil spill modelling for deep sites).³⁷

The shortcomings of the EIA process is evident in an assessment of the environmental statement for the BP Alligin development, which lies within the Faroe-Shetland Sponge Belt MPA. It was expected to involve well-drilling, significant seabed infrastructure and the discharge at sea of over 1500 tonnes of water-based mud and drill cuttings. However, BP claimed that the development would not have any significant adverse impact on the MPA. This is an area known to have deep-sea sponge communities, an internationally recognised habitat of conservation concern,²²² ocean quahog aggregations, and many types of dolphins and whales recorded. The environmental statement concluded with: "*No significant adverse impacts are anticipated that would warrant specific mitigation measures or monitoring conditions*". Without a critical engagement, the UK regulator agreed and approved the project,²²³ which began production in February 2020.²²⁴

The environmental work that underpins much of the approval and decision-making around offshore energy developments is informed by the Strategic Environmental Assessment (SEA) process.²²⁵ It has emerged from analysis for this report and in feedback from environmental organisations that there is a general tendency for these assessments to dismiss or downplay some impacts of developments on the marine environment. Additionally, there are frequent delays in including new evidence or technical information in consultation responses not being adequately captured at all.

In the latest assessment, Offshore Energy Strategic Assessment 4 (OESEA4), ²¹⁷ the impacts of seismic sound on marine mammal behaviour were classed as minor as they are "short-term impacts", despite the surveys often taking months to complete. Impacts of drilling on marine life are also downplayed despite a wealth of studies to the contrary.^{60,71,74,226-228} The government report further dismissed contaminated drilling discharges because they are considered to disperse widely and not accumulate in significant quantities, despite evidence that PAHs found in drill cutting piles have had demonstrable negative effects on fish, including haemorrhages and lesions.^{229,230}

EXECUTIVE SUMMARY

AN APPRECIATION OF THE UK'S SEAS

INTRODUCTION

→ THE IMPACTS OF OFFSHORE OIL AND GAS ON THE UK'S MARINE ENVIRONMENT

OUR FUTURE SEAS

CASE STUDIES: MARINE PROTECTED AREA

REFERENCES

In the context of oil spill risk, OESEA4 states that mortality in marine mammals following oil exposure is unlikely, despite it having been observed in multiple studies on species such as otters,^{30,231} common seals and orca²³¹ and bottlenose dolphins.²³² The important concept of the precautionary approach, which enables decision-makers to adopt precautionary measures when scientific evidence is uncertain, seems to rarely be implemented, despite being advised by OSPAR²³³ and other good practice guidance.

Regulation around oil and gas activity is increasing and OSPAR highlighted progress in the use and discharge of problematic chemicals and in the decommissioning of infrastructure. But OSPAR also acknowledged that there is a real issue in understanding the reality of risks and impacts and actual consequences in the marine environment.² Harmful chemicals are still being discharged during decommissioning and better guidelines are needed to manage seismic surveys and other marine noise issues. Improved controls on the use and release of plastics in offshore oil and gas, and improved monitoring of cumulative impacts are also proposed; from 2023, OSPAR will be assessing the impacts of climate change on the sea area and will consider pollution prevention measures in the context of climate impacts.²

In the meantime, however, new oil and gas developments continue to be approved with all that means for the UK's seas.



2.11 International Good Practice

A few countries are taking considerable action, and leading the way in the phasing out of offshore oil and gas. Denmark, Ireland, France, Spain, Belize, Greenland, Costa Rica, Sweden, and Wales have all joined the Beyond Oil and Gas Alliance, launched at COP26 in Glasgow in 2021, and have all ceased new licensing and set clear targets for phasing out of oil and gas production.²³⁴ Belize and Greenland cite marine environmental protection as the main driver for change.²³⁵

The approach these countries are taking accommodates the ongoing need for oil and gas while renewable alternatives become mainstream and comply with just transition commitments by helping businesses and individuals prepare and plan for the changes to come. Some regions and states have taken similar steps including New South Wales in Australia, which banned offshore oil and gas exploration in 2022.²³⁶

Many countries have specific policies relating to the protection of MPAs from offshore oil and gas impacts. In 2019, Canada banned oil and gas development in all its protected areas,²³⁷ after it decided to adopt the highest standards set out in the International Union for Conservation of Nature (IUCN) Guidelines,^{141,142} helping to redress the balance between prioritising oil and gas and protecting biodiversity.²³⁸ This was reportedly partly in response to a public outcry to the announcement that the Laurentian Channel MPA – which protects among other things, porbeagle shark breeding grounds, leatherback turtles and sea pens²³⁹ – would allow oil and gas extraction in all but 2% of its area.¹⁵¹

Most of the USA's National Marine Sanctuaries are similarly protected from oil and gas development.²⁴⁰ Papahānaumokuākea Marine National Monument in Hawai'i is the largest contiguous fully protected conservation area under American jurisdiction and one of the largest MPAs in the world with an area of 1,508,870 km2, throughout which all exploring for, developing, or producing oil, gas, or minerals is prohibited.²⁴¹ In Australia, the Great Barrier Reef marine park (344,400 km2) has been completely protected from offshore oil and gas developments since its proclamation in 1975.²⁴²

While leading efforts to phase out oil and gas, these countries are also protecting their seas and the marine life they sustain.

EXECUTIVE SUMMARY

AN APPRECIATION OF THE UK'S SEAS

INTRODUCTION

THE IMPACTS OF OFFSHORE OIL AND GAS ON THE UK'S MARINE ENVIRONMENT

→ OUR FUTURE SEAS

CASE STUDIES: MARINE PROTECTED AREA

REFERENCES

Conclusion: Our Future Seas

Decisions about offshore oil and gas are not just about their significant and long-term contribution to greenhouse gas emissions, but also about the health of our beautiful and biodiverse seas that are essential for regulating climate. Continuing to license and approve new oil and gas production commits us to a whole suite of devastating impacts on the UK seas that will go on for decades and potentially have a much more prolonged negative legacy on our marine ecosystems.

The benefits to the UK from healthy seas extend far beyond sustaining fisheries, from new compounds for pharmaceuticals²⁴³ to recreation²⁴⁴ and wellbeing²⁴⁵ to protection of our coasts from erosion¹⁴. A wide range of initiatives are currently investing in healthier UK seas, establishing Marine Protected Areas and strengthening their protection, restoration and rewilding areas. Furthermore, helping nature to rebuild the oyster reefs and seagrass meadows that we have lost, improve the management of fisheries, innovate to reduce the footprint of trawling and dredging, and develop sustainable aquaculture. All these actions will be undermined by new offshore oil and gas projects and not just for the next few years, but for decades.

The accepted evidence and advice from the UN and scientists around the world is that real protection of the ocean is essential for human life and for regulating our climate. Halting the licensing and approval of new offshore oil and gas would not just be an opportunity for the UK to build on its offshore wind success and become a leader in just transition to phase out oil and gas extraction,²³ it would also be an enormous endorsement of the UK government's commitment to marine conservation and the protection of biodiversity. The UK's seas may have been heavily impacted and modified, but they are still **rich** and **beautiful** and contain oases of **wonder** and **diversity**.

Importantly, they still have the capacity for recovery to the fish-filled waters sustained by rich reefs that we had historically.

The ocean is already key in mitigating the worst of climate change.¹⁸ Over 90% of the heat trapped by rising carbon dioxide is absorbed by the ocean and 25-30% of carbon dioxide that would otherwise stay in the atmosphere and cause more warming. Without that capacity, we would be in a much worse situation today.

This is the capacity of a degraded ocean that we have not been looking after properly. There is great potential for much more carbon storage in a healthy, well-protected ocean, with numerous highly protected marine reserves, with minimal bottom trawling and dredging and with all the other impacts on marine ecosystems significantly reduced. This unrealised potential for the ocean to be a much more effective climate action tool is becoming increasingly acknowledged, fuelling calls for more effective ocean protection.

The conflict between expanding oil and gas extraction and protecting marine biodiversity is a global experience, with hydrocarbon extraction impacting marine ecosystems around the world. However, routine co-location with Marine Protected Areas is rare.²⁴⁶ For a country claiming to be a world leader in climate action and marine conservation, this lack of consistency is shocking and it is time the public was more aware of this issue.

Stopping new oil and gas infrastructure and extraction will reduce the problems we are storing up for future generations. These are long-term commitment to emissions and infrastructure, the noise and pollution, the expensive and complex decommissioning challenges and along with it a long list of impacts on our marine environment.

Figure 14. Multiple threats to the ocean

OVER-EXPLOITATION Overfishing, today and previously, reduces commercial fish stocks and limits ability for recovery.



CO.,

CLIMATE CHANGE

CO₂ in the atmosphere is absorbed by the ocean (around 25-30%), once in the ocean it makes the ocean more and more acidic, lowering the pH. This makes it harder for crustaceans to build thick strong shells, which they use for protection.







companies is used to make plastic. Plastic wastes ends up in the ocean, marine life ingests and is harmed by plastic waste.

Crude oil extracted by oil & gas

PLASTICS

OIL & GAS IMPACTS Seismic surveys release extreme amounts of sound energy into the ocean, they cause marine organisms stress, injury and sometimes death.

CLIMATE CHANGE

Greenhouse gasses like CO₂ absorb extra heat energy from the sun, warming our planet. Around 90% of the heat trapped by greenhouse gasses is absorbed by the ocean, which would otherwise stay in the atmosphere causing more warming. As sea temperatures rise, oxygen levels fall. Less oxygen in the sea reduces fish species.

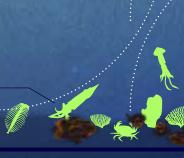
OIL & GAS IMPACTS Infrastructure directly leaking chemical pollutants, microplastics, and oil.

CLIMATE CHANGE

Sea level rise, caused by higher global temperatures and melting ice, changes coastal habitats by submerging them deeper in water.

A STATE

OIL & GAS IMPACTS Drill muds and cuttings disposed on the sea bed leach pollutants to surrounding waters and organisms.





OIL & GAS IMPACTS Pipelines cutting through stressed benthic habitats.

OVER-EXPLOITATION

Bottom trawling drags nets across the sea floor, damaging ecologically important habitats and species like mussel reefs and Ocean quahogs.





IN DEEP WATER

CONTENTS EXECUTIVE SUMMARY

EXECUTIVE SUMMARY

AN APPRECIATION OF THE UK'S SEAS

INTRODUCTION

THE IMPACTS OF OFFSHORE OIL AND GAS ON THE UK'S MARINE ENVIRONMENT

→ OUR FUTURE SEAS

CASE STUDIES: MARINE PROTECTED AREA

REFERENCES

Considering the wide range of marine ecosystem impacts associated with offshore oil and gas, in addition to the devasting climate impact of continuing to extract fossil fuels, the over-riding policy recommendation is to **halt licensing and approval of new offshore oil and gas extraction in UK waters**.

This advice is underpinned by guidance from the International Energy Agency⁴ and a wide range of UK and global analysis. Halting the licensing of new offshore oil and gas projects in the UK will benefit international climate action and the UK's international reputation.

The current unfolding situation with hundreds of new licences being awarded and dozens of new oil and gas installations up for approval or coming online over the next few years is completely incompatible with a healthy future for our seas. All our marine areas need to be well managed to sustain and support us in an uncertain future, but it is particularly important that the UK government ramps up the protection of our most diverse and productive sites, many of which fall within our MPA network.

The seas around the UK are wonderful and diverse and full of life and they are a vital part of climate solutions.^{13,247} But instead of delivering on domestic and international commitments for ocean conservation, with each new oil and gas licensing, they are becoming more industrialised and places that are too noisy, too polluted, too built-up, and too disturbed for our marine life to thrive.

Allowing new offshore oil and gas projects will not cut our energy bills or increase our energy security. It will build more infrastructure and create more emissions which are at odds with domestic and global climate commitments. Committing to halt this rapidly outdated industry will allow us to recover our marine ecosystems, including better-managed MPAs, and more sustainable fisheries, prioritising renewable offshore energy and restore the rich and beautiful seas to which we all aspire.



Case Studies: Marine Protected Area

Marine Protected Areas (MPAs) are supposed to be some of our most special and highly protected sea areas, where marine life can thrive, be safe from human impacts and can deliver government commitments for clean, healthy, diverse, and productive seas supporting people and nature.²⁹⁹

Whilst many people are now aware of the widespread impacts of destructive fishing methods like trawling and dredging in MPAs,³⁰⁰ very few people appreciate the extent of oil and gas activity in these places, or the direct and indirect effects fossil fuel extraction is having on our most important ocean places.

DEAD MAN'S FINGERS WITH POLYCHAETE AND A COMMON SUNSTAR ST ABB'S HEAD, SCOTLAND

Figure 15. Oil and gas impacts on features and functioning of Marine Protected Area

36

CARBON

ال

2

CARBON

FUNCTION OF A GOOD MPA

- Creates habitats and protections to increase the number of fish, allow them to grow larger and increase the species diversity
- Increases resilience to
 environmental change
- Protects and restores marine
 habitats
- Adult fish and shellfish spill over into adjacent areas.
- Protecting a small area benefits a large area.

INCLUDED IN GOOD MPAS

Protection of the sea floor and reef
 habitats where fish spawn and feed

3

*>

- No or restricted fishing (line fishing)
 produces more and bigger fish
- Non-extractive activities like diving could be allowed
- Blue carbon sequestration
- Good monitoring and enforcement
 Less noise pollution and
 disturbance

INCLUDED IN BAD MPA

- Sea floor bottom trawled
- Infrastructure allowed to be built
- Overall fewer and smaller fish with reduced biodiversity
- Carbon being released from degraded habitats
- Poor monitoring and enforcement
 High levels of disturbance,
 - particularly noise pollution

EXECUTIVE SUMMARY

AN APPRECIATION OF THE UK'S SEAS

INTRODUCTION

THE IMPACTS OF OFFSHORE OIL AND GAS ON THE UK'S MARINE ENVIRONMENT

OUR FUTURE SEAS

→ CASE STUDIES: MARINE PROTECTED AREA

REFERENCES

5.1 Dogger Bank Special Area of Conservation

Dogger Bank Special Area of Conservation (SAC) is a rich, productive, and unique sandbank feature³⁰¹ in the North Sea that has sustained sand eel and commercially important fish populations for centuries.³⁰² It overlaps substantially with the Southern North Sea SAC³⁰³ which is designated to protect harbour porpoise populations.³⁰³ It is regarded as a particularly important part of the UK MPA network because it is the largest single expanse of a sandbank in UK waters, including more than 70% of the UK's sandbank habitat, and its glacial formation makes its sandbank feature particularly interesting.³⁰⁴

In 2022 trawling and dredging were banned in the MPA,¹⁴⁴ improving the protection offered to the sandbank habitat conservation feature. With this protection, recovery of currently scarce species including the thornback ray³⁰⁵ could be possible. However, current and any future oil and gas activity undermine existing and future protection and drastically reduce the benefits which could be delivered by the mobile fishing ban.

Within the boundary of the Dogger Bank Special Area of Conservation, our analysis has shown there are **176** wells, **13 platforms and a network** of **633 km of associated pipelines**.

The marine life associated with the sandbank habitat includes worms, amphipods, bivalves, crabs, flatfish, and dense aggregations of brittlestars.³⁰⁶ There are areas of soft coral, branching bryozoans (sea chervil) and reef-building tubeworms (serpulids).³⁰⁷ Sand eels support a diverse ecosystem, prey species for grey seals and common seals,³⁰⁸ harbour porpoises^{303,309} and many species of seabird. Ocean quahogs are also found here.³⁰⁶ Minke whales, long-finned pilot whales, bottlenose dolphins, common dolphins, white-beaked dolphins, and Atlantic white-sided dolphins use the area too.³¹⁰

The Dogger Bank SAC is already heavily impacted by the offshore fossil fuel industry. Within the boundary of the SAC, our analysis has shown there are 176 wells, 13 platforms and a network of 633 km of

associated pipelines. The estimated physical footprint of the platform and well infrastructure is 0.188km2. The estimated area impacted by the associated drill cuttings for these wells and platforms is 71 km2.³¹¹

In terms of noise impacts on cetaceans, the focus here is on the potential impacts on harbour porpoises, as a designated feature of the Southern North Sea SAC.³⁰³ Harbour porpoises are particularly sensitive to disturbance and vulnerable as their high metabolic rate, small size and low-fat reserves mean behavioural responses are potentially costly.^{75,77} Where disturbance increases energy demands or decreases foraging efficiency there is the potential for significant effects on survival at the level of the individual and population.⁹⁵ Behavioural and physiological responses to both continuous and impulsive anthropogenic noises have been observed in porpoises.^{312, 77} When echolocation detectors were deployed on Dogger Bank at an offshore gas platform before, during and after construction, coupled with detectors at control sites to monitor porpoise activity,²⁵⁵ they reported displacement with significantly less porpoise activity during the year-long drilling and construction phase, with activity returning to baseline levels five months post construction.

5.2 East of Gannet and Montrose NCMPA

East of Gannet and Montrose Fields Nature Conservation MPA is important for ocean quahog and unusual deep-sea mud habitats but both features are rated as an unfavourable condition.³¹³ This is unsurprising as the site is extensively used for offshore oil and gas.³¹⁴ Rather than work to recover the site, additional new areas are currently on offer for oil and gas development as part of the latest licensing round³¹⁵ which will have further adverse effects.

The MPA was proposed for the protection of ocean quahog aggregations and offshore deep-sea muds.³¹⁴ Offshore subtidal sand and gravel habitats at depths between 80 and 100m, which are suitable for colonisation by ocean quahog are also included as a designated feature.³¹⁶ The offshore deep-sea muds present are one of the few examples of Atlantic-influenced offshore deep-sea mud habitats on the continental shelf in the region³¹⁷ and this is the only MPA in the northern North Sea designated to protect offshore deep-sea muds³¹⁸ which are being increasingly acknowledged for their blue carbon value.¹⁷³

The muddy sediment, sea pens and presence of *N. norvegicus* burrows are all indicative of the OSPAR habitat 'sea pen and burrowing megafauna communities'³¹⁹ and the UK Biodiversity Action Plan priority habitat

IN DEEP WATER

CONTENTS

EXECUTIVE SUMMARY

AN APPRECIATION OF THE UK'S SEAS

INTRODUCTION

THE IMPACTS OF OFFSHORE OIL AND GAS ON THE UK'S MARINE ENVIRONMENT

OUR FUTURE SEAS

→ CASE STUDIES: MARINE PROTECTED AREA

REFERENCES

'Mud Habitats in Deep Water'.³²⁰ Three species of sea pens have been reported from the site,³¹⁸ and the site also includes important habitat for the Norway lobster,³¹³ a burrowing crustacean with an important role in oxygenating the upper sediment layers.³²¹

There is extensive hydrocarbon activity in the northern and western parts of the MPA. There are a total of 225 wells, 4 platforms and 827km of pipeline. The estimated physical footprint of the platform and well infrastructure is 0.179km². The estimated area impacted by the associated drill cuttings for these wells and platforms is 55 km². This infrastructure is thought likely to have impacted ocean quahog populations in the MPA.³¹³ Recovery of populations from disturbance is likely to be extremely slow, on the order of centuries.³¹³ It is thought that UK waters act as a sink for the species, with larval recruits originating from Icelandic waters and long periods between successful recruitment events. It is, therefore, important that the abundance and age structure is conserved in the long term to maintain the population within the site.³¹³

While cetaceans are not a designated feature of the MPA, there is scope for noise impacts on cetacean species which are still protected by law throughout UK waters. Based on their distribution and observations, harbour porpoises, white-beaked dolphins, Atlantic white-sided dolphins, bottlenose dolphins and minke whales are the most likely species to be impacted by noise in the EGMF MPA.³²²⁻³²⁴ A high level of seismic survey activity has been reported throughout this site, with implications for marine mammals and other species.

5.3 Faroe-Shetland Sponge Belt Nature Conservation Marine Protected Area

This large MPA is a biodiversity hotspot of international importance, home to diverse sponge aggregations, and frequented by long-finned pilot whales, Atlantic white-sided dolphins and many other residents and migrant marine mammals.²⁹⁸ Hydrocarbon exploration and production activities have been taking place in the Faroe-Shetland Channel since the early 1990s²² and a large proportion of this MPA is currently being offered in the latest licensing round315, threatening more habitat loss, disturbance, and pollution.

The Faroe-Shetland Sponge Belt Nature Conservation MPA is home to diverse boreal ostur sponge communities unlike those found anywhere else and is categorised as a Vulnerable Marine Ecosystem,



IN DEEP WATER

CONTENTS

EXECUTIVE SUMMARY

AN APPRECIATION OF THE UK'S SEAS

INTRODUCTION

THE IMPACTS OF OFFSHORE OIL AND GAS ON THE UK'S MARINE ENVIRONMENT

OUR FUTURE SEAS

→ CASE STUDIES: MARINE PROTECTED AREA

REFERENCES

of international value and interest.²⁶⁶ They create rich and productive habitats for many other species including endangered sharks, rays and chimaerae.^{261,264} They are important in ocean nutrient cycling³²⁵ and are likely to be important for fisheries.²⁶³

In addition to the sponge communities, the main ecological features for designation are ocean quahog aggregations and offshore subtidal sands and gravels. The conservation status of all these features is classed as unfavourable. The area is interesting from an oceanographic point of view, where warm Atlantic water overlies cold water from the Norwegian sea,³²⁶ creating an extreme and varying thermal gradient which influences the biodiversity of marine life in the area.³²⁷ Other species of conservation interest include anemones, cup corals, sea pens, and soft corals and ocean curiosities including sea spiders with 40cm leg spans and enormous basket stars, relatives of normal starfish but with ultra-branching arms with over 5000 arm tips.³²⁸ The Faroe-Shetland Channel is well known for its abundance of large whales and dolphins.^{329,330,331} Fin whales are thought to be seasonal migrants and summer visitors, and there are also occasional sightings of blue whales, sei whales and humpback whales. Long-finned pilot whales, Atlantic white-sided dolphins, white-beaked dolphins, and harbour porpoises are all common in the MPA. Oil and gas activity is already underway near these features of conservation interest.²⁶³

Within the boundary of Faroe-Shetland Sponge Belt MPA, there are 285 wells, 543 km of pipeline and currently no platforms. The estimated physical footprint of the well infrastructure is 0.29km². The estimated area impacted by the associated drill cuttings for these wells is 57 km². A study of the Laggan field which is within the MPA showed major impacts on seabed ecology after drilling and only partial recovery after 10 years.⁷⁴ The construction and operation of oil infrastructure have a visible impact on the distribution of marine species that have been studied using seafloor imaging.³³²



EXECUTIVE SUMMARY

AN APPRECIATION OF THE UK'S SEAS

INTRODUCTION

THE IMPACTS OF OFFSHORE OIL AND GAS ON THE UK'S MARINE ENVIRONMENT

OUR FUTURE SEAS

CASE STUDIES: MARINE PROTECTED AREA

→ REFERENCES

References

1. Galparsoro, I. et al. Reviewing the ecological impacts of offshore wind farms. npj Ocean Sustainability 1, 1 (2022). 2. Marappan, S., Stokke, R., Malinovsky, M.P., & Taylor, A. Assessment of impacts of the offshore oil and gas industry on the marine environment. in OSPAR. 2023: The 2023 Quality Status Report for the North-East Atlantic. (OSPAR Commission. 2022) 3. Welsby, D., Price, J., Pye, S. & Ekins, P. Unextractable fossil fuels in a 1.5 °C world. Nature 597. 230-234 (2021). 4. IEA. Net Zero by 2050. https://www.iea.org/ reports/net-zero-by-2050 (2021). 5. BEIS/Prime Minister's Office. UK enshrines new target in law to slash emissions by 78% by

2035. https://www.gov.uk/government/news/ukenshrines-new-target-in-law-to-slash-emissionsby-78-by-2035 (2021).

6. UNFCCC. The Paris Agreement. https://unfccc. int/process-and-meetings/the-paris-agreement/ the-paris-agreement (Undated).
7. Supran, G., Rahmstorf, S. & Oreskes, N. Assessing ExxonMobil's global warming projections.

Science **379**, eabk0063. 8. Franta, B. Early oil industry disinformation on global warming. *Environmental Politics* **30**, 663–668 (2021).

 9. ExxonMobil. https://www.exxonmobil.co.uk/ company/overview/uk-operations/production. https://www.exxonmobil.co.uk/company/overview/uk-operations/production (2019).
 10. McCauley, D. J. *et al.* Marine defaunation: Animal loss in the global ocean. *Science* **347**, 1255641 (2015).

11. Worm, B. *et al.* Impacts of Biodiversity Loss on Ocean Ecosystem Services. *Science* **314**, 787–790 (2006).

12. Palumbi, S. R. et al. Managing for ocean biodiversity to sustain marine ecosystem services. *Frontiers in Ecology and the Environment* **7**, 204–211 (2009).

13. Hoegh-Guldberg, O. *et al.* The ocean as a solution to climate change: Five opportunities for action. (2019).

14. Smale, D. A., Burrows, M. T., Moore, P., O'Connor, N. & Hawkins, S. J. Threats and knowledge gaps for ecosystem services provided by kelp forests: a northeast Atlantic perspective. *Ecology and Evolution* **3**, 4016–4038 (2013).

 Ondiviela, B. *et al.* The role of seagrasses in coastal protection in a changing climate. *Coastal Engineering* **87**, 158–168 (2014).
 Boor, I. S. M. *et al.* Boom not bust: Cooperative management as a mechanism for improving the

management as a mechanism for improving the commercial efficiency and environmental out-

comes of regional scallop fisheries. *Marine Policy* **132**, 104649 (2021).

 Avdelas, L. et al. The decline of mussel aquaculture in the European Union: causes, economic impacts and opportunities. *Reviews in Aquaculture* 13, 91–118 (2021).
 Hoegh-Guldberg, O., Northrop, E. & Lubchen-

co, J. The ocean is key to achieving climate and societal goals. *Science* **365**, 1372–1374 (2019).
19. Laffoley, D. *et al.* The forgotten ocean: Why COP26 must call for vastly greater ambition and urgency to address ocean change. *Aquatic Conservation: Marine and Freshwater Ecosystems* **32**, 217–228 (2022).

 Roberts, C. M. *et al.* Marine reserves can mitigate and promote adaptation to climate change. *Proc Natl Acad Sci USA* **114**, 6167 (2017).
 Duarte, C. M. *et al.* Rebuilding marine life. *Nature* **580**, 39–51 (2020).

 Vad, J. et al. Chapter Two - Potential Impacts of Offshore Oil and Gas Activities on Deep-Sea Sponges and the Habitats They Form. in Advances in Marine Biology (ed. Sheppard, C.) vol. 79 33–60 (Academic Press, 2018).
 Animah, I. & Shafiee, M. Condition assessment, remaining useful life prediction and life

extension decision making for offshore oil and gas assets. *Journal of Loss Prevention in the Process Industries* **53**, 17–28 (2018). 24. Hjorth, M. et al. Effects of Oil and Gas *Production On Marine Ecosystems and Fish Stocks in the Danish North Sea: Review. Report for WSP Denmark.* https://mst.dk/media/222352/ oil_gas-effect-report_final.pdf (2021). 25. Stowe, T. J. & Underwood, L. A. Oil spillages affecting seabirds in the United Kingdom, 1966–1983. *Marine Pollution Bulletin* **15**, 147–152 (1984)

 Kinger, J., Taylor, P. & Hiscock, K. Rocky
 Shores monitoring programme. *Proceedings of* the Royal Society of Edinburgh. Section B. Biological Sciences **103**, 181–200 (1995).
 Riddick, S. N. *et al.* Methane emissions from oil and gas platforms in the North Sea. *Atmospheric Chemistry and Physics* **19**, 9787–9796 (2019).
 Cordes, E. E. *et al.* Environmental Impacts of the Deep-Water Oil and Gas Industry: A Review to Guide Management Strategies. *Frontiers in Environmental Science* **4**, (2016).
 Frost, K. J. *et al.* Alaska, and Adjacent Areas Following the Exxon Valdez Oil Spill Marine Mammal Study Number 5. (1994).

 Garrott, R. A., Eberhardt, L. L. & Burn, D. M. Mortality of sea otters in Prince William Sound following the Exxon Valdez oil spill. *Marine Mammal Science* 9, 343–359 (1993).
 Kerr, R., Kintisch, E. & Stokstad, E. Will Deepwater Horizon Set a New Standard for Catastrophe? Science **328**, 674–675 (2010). 32. Montagna, P. A. *et al.* Deep-Sea Benthic Footprint of the Deepwater Horizon Blowout. *PLOS ONE* **8**, e70540 (2013).

33. Bodkin JL et al. Long-term effects of the Exxon Valdez oil spill: sea otter foraging in the intertidal as a pathway of exposure to lingering oil. *Mar Ecol Prog Ser* 447, 273–287 (2012).
34. Heintz, R. A., Short, J. W. & Rice, S. D.
Sensitivity of fish embryos to weathered crude oil: Part II. Increased mortality of pink salmon (Oncorhynchus gorbuscha) embryos incubating downstream from weathered Exxon valdez crude oil. *Environmental Toxicology and Chemistry* 18, 494–503 (1999).

35. Matkin, C. O., Saulitis, E. L., Ellis, G. M., Olesiuk, P. & Rice, S. D. Ongoing population-level impacts on killer whales Orcinus orca following the 'Exxon Valdez' oil spill in Prince William Sound, Alaska. *Marine Ecology Progress Series* **356**, 269–281(2008).

36. Muehlenbachs, L., Cohen, M. A. & Gerarden, T. The impact of water depth on safety and environmental performance in offshore oil and gas production. *Energy Policy* **55**, 699–705 (2013).
37. Gallego, A. *et al.* Current status of deepwater oil spill modelling in the Faroe-Shetland Channel, Northeast Atlantic, and future challenges. *Marine Pollution Bulletin* **127**, 484–504 (2018).
38. Jernelöv, A. The threats from oil spills: now, then, and in the future. *Ambio* **39**, 353–366 (2010).

39. Moore, J. et al. SEA EMPRESS SPILL: IM-PACTS ON MARINE AND COASTAL HABITATS. International Oil Spill Conference Proceedings **1997**, 213–216 (1997).

40. Banks, A. N. *et al.* The Sea Empress oil spill (Wales, UK): Effects on Common Scoter Melanitta nigra in Carmarthen Bay and status ten years later. *Marine Pollution Bulletin* **56**, 895–902 (2008). 41. Webster, L. *et al.* Long-term Monitoring of Polycyclic Aromatic Hydrocarbons in Mussels (Mytilus edulis) Following the Braer Oil Spill†. *Analyst* **122**, 1491–1495 (1997).

42. Conroy, J. & Kruuk, H. Changes in Otter Numbers in Shetland Between 1988 and 1993. *Oryx* vol. 29 197–204 (1995).

43. Hall, A. J., Watkins, J. & Hiby, L. The impact of the 1993 Braer oil spill on grey seals in Shetland. *Science of The Total Environment* **186**, 119–125 (1996).

44. Goodlad, J. Effects of the Braer oil spill on the Shetland seafood industry. *Science of The Total Environment* **186**, 127–133 (1996).

45. Equinor. *Rosebank Environmental Statement ES/2022/001.* https://assets.publishing.service. gov.uk/government/uploads/system/uploads/ attachment_data/file/1097880/Rosebank_Environmental_Statement_-_Final_for_Submission_To_OPRED_Equinor_3rd_August_2022. pdf (2022).

46. Baker, J. R., Jones, A. M., Jones, T. P. & Watson, H. C. Otter Lutra lutra L. mortality and marine oil pollution. *Biological Conservation* **20**, 311–321 (1981).

47. Joye, S. B. et al. The Gulf of Mexico ecosystem, six years after the Macondo oil well blowout. Deep Sea Research Part II: Topical Studies in Oceanography 129, 4–19 (2016).
48. Law, R. J. & Hellou, J. Contamination of Fish and Shellfish Following Oil Spill Incidents. Environmental Geosciences 6, 90–98 (1999).
49. Bakhmet, I., Fokina, N. & Ruokolainen, T. Changes of Heart Rate and Lipid Composition in Mytilus Edulis and Modiolus Modiolus Caused by Crude Oil Pollution and Low Salinity Effects. J Xenobiot 11, 46–60 (2021).

50. Fariñas-Franco, J. M. et al. Are we there yet? Management baselines and biodiversity indicators for the protection and restoration of subtidal bivalve shellfish habitats. *Science of The Total Environment* **863**, 161001 (2023).

51. DeLeo, D. M., Ruiz-Ramos, D. V., Baums, I. B. & Cordes, E. E. Response of deep-water corals to oil and chemical dispersant exposure. *Deep Sea Research Part II: Topical Studies in Oceanography* **129**, 137–147 (2016).

52. DeLeo, D. M., Lengyel, S. D. & Cordes, E. E. Assessing Oil Spill Impacts to Cold-Water Corals of the Deep Gulf of Mexico. 2016. PO13F-05 (2016). 53. OSPAR. Assessment of the OSPAR Report on Discharges, Spills and Emissions from Offshore Installations 2009 - 2018. https://www.ospar.org/ documents?v=43787#:~:text=The%20total%20 quantity%20of%20dispersed%20oil%20discharged%20with%20produced%20and,a%20 19%25%20decrease%20from%202009. (2020). 54. OSPAR. OSPAR report on discharges, spills and emissions from offshore oil and gas installations in 2012. https://oap-cloudfront.ospar. org/media/filer_public/54/79/54796902-37e5-4166-816c-5177bf65b584/p00634e_offshore_ discharges_report_2012.pdf (2014). 55. Dong, Y., Liu, Y., Hu, C., MacDonald, I. R. & Lu,

Y. Chronic oiling in global oceans. *Science* **376**, 1300–1304 (2022).

56. Camphuysen, K. C. J. Declines in oil-rates of stranded birds in the North Sea highlight spatial patterns in reductions of chronic oil pollution. *Marine Pollution Bulletin* **60**, 1299–1306 (2010).
57. Camphuysen, K. & Heubeck, M. Beached Bird Surveys in the North Sea as an Instrument to Measure Levels of Chronic Oil Pollution. in Oil Pollution in the North Sea (ed. Carpenter, A.) 193–208 (Springer International Publishing, 2016). doi:10.1007/698_2015_435. 58. Neff, J., Lee, K. & DeBlois, E. M. Produced Water: Overview of Composition, Fates, and Effects. in Produced Water: Environmental Risks and Advances in Mitigation Technologies (eds. Lee, K. & Neff, J.) 3–54 (Springer New York, 2011). doi:10.1007/978-1-4614-0046-2_1. 59. OSPAR. Report on impacts of discharges of oil and chemicals in produced water on the marine

environment. https://www.ospar.org/documents?v=47303 (2021).

60. Bakke, T., Klungsøyr, J. & Sanni, S. Environmental impacts of produced water and drilling waste discharges from the Norwegian offshore petroleum industry. *Marine Environmental Research* **92**, 154–169 (2013).

61. Hansen, B. H. *et al.* Embryonic exposure to produced water can cause cardiac toxicity and deformations in Atlantic cod (Gadus morhua) and haddock (Melanogrammus aeglefinus) larvae. *Marine Environmental Research* **148**, 81–86 (2019). 62. Meier, S. *et al.* DNA damage and health effects in juvenile haddock (Melanogrammus aeglefinus) exposed to PAHs associated with oil-polluted sediment or produced water. *PLOS ONE* **15**, e0240307 (2020).

63. Neff, J. M. Polycyclic aromatic hydrocarbons in the aquatic environment. *Biol. Conserv.;(United Kingdom)* **18**, (1980).

64. Tuvikene, A. Responses of fish to polycyclic aromatic hydrocarbons (PAHs). *Annales Zoologici Fennici* **32**, 295–309 (1995).

65. Sundt, R. C., Pampanin, D. M., Grung, M., Baršienė, J. & Ruus, A. PAH body burden and biomarker responses in mussels (Mytilus edulis) exposed to produced water from a North Sea oil field: Laboratory and field assessments. Marine Pollution Bulletin 62, 1498-1505 (2011). 66. Capuzzo, J. M., Lancaster, B. A. & Sasaki, G. C. The effects of petroleum hydrocarbons on lipid metabolism and energetics of larval development and metamorphosis in the american lobster (homarus americanus Milne Edwards), Marine Environmental Research 14, 201-228 (1984). 67. Kho. F. et al. Current understanding of the ecological risk of mercury from subsea oil and gas infrastructure to marine ecosystems. Journal of Hazardous Materials 438, 129348 (2022). 68. Al-Kindi, S., Al-Bahry, S., Al-Wahaibi, Y., Taura, U. & Joshi, S. Partially hydrolyzed polyacrylamide: enhanced oil recovery applications, oil-field produced water pollution, and possible solutions. Environmental Monitoring and Assessment 194, 875 (2022).

69. Xiong, B. et al. Polyacrylamide degradation

and its implications in environmental systems. *npj Clean Water* **1**, 1–9 (2018).

70. Cruz, A. M. & Krausmann, E. Vulnerability of the oil and gas sector to climate change and extreme weather events. *Climatic Change* **121**, 41–53 (2013).

71. Santos, M. F. L., Lana, P. C., Silva, J., Fachel, J. G. & Pulgati, F. H. Effects of non-aqueous fluids cuttings discharge from exploratory drilling activities on the deep-sea macrobenthic communities. *Deep Sea Research Part II: Topical Studies in Oceanography* **56**, 32–40 (2009).
72. Veltman, K., Huijbregts, M. A., Rye, H. & Hertwich, E. G. Including impacts of particulate emissions on marine ecosystems in life cycle assessment: The case of offshore oil and gas production. *Integrated Environmental Assessment and Management* **7**, 678–686 (2011).
73. Taylor, J., Drewery, J., & Boulcott, P. *1218S Cruise Report: Monitoring survey of Faroe-Shet-*

land Sponge Belt NCMPA, Rosemary Bank Seamount NCMPA and Wyville Thomson Ridge SAC. https://data.jncc.gov.uk/data/6b1576f1-2b10-45ed-9d91-e2ff4f8d7f9c/JNCC-Report-630-FINAL-WEB.pdf (2019).

74. Jones DOB, Gates AR, & Lausen B. Recovery of deep-water megafaunal assemblages from hydrocarbon drilling disturbance in the Faroe– Shetland Channel. *Mar Ecol Prog Ser* **461**, 71–82 (2012).

75. Duarte, C. M. *et al.* The soundscape of the Anthropocene ocean. *Science* **371**, eaba4658 (2021).

76. Krause, B. Voices of the wild: animal songs, human din, and the call to save natural soundscapes. (Yale University Press, 2015).
77. Williams, W.J., Curnick, D.J., & Deaville, R. (last). Identification of key species in the UK, with a focus on English waters, sensitive to underwater noise. https://randd.defra.gov.uk/ProjectDetails?ProjectId=20856 (2021).
20. Oke G. Dashkill, D.L. Dek and M.A.

78. Chou, E., Southall, B. L., Robards, M. & Rosenbaum, H. C. International policy, recommendations, actions and mitigation efforts of anthropogenic underwater noise. *Ocean & Coastal Management* **202**, 105427 (2021).

79. Rako-Gospić, N. & Picciulin, M. Chapter
20 - Underwater Noise: Sources and Effects
on Marine Life. in *World Seas: An Environmental Evaluation* (Second Edition) (ed. Sheppard, C.)
367–389 (Academic Press, 2019). doi:https://doi.org/10.1016/B978-0-12-805052-1.00023-1.
80. Mooney, T. A., Andersson, M. H. & Stanley, J.
Acoustic impacts of offshore wind energy on fishery resources. *Oceanography* 33, 82–95 (2020).
81. Nowacek, D. P. *et al.* Marine seismic surveys and ocean noise: time for coordinated and

prudent planning. *Frontiers in Ecology and the Environment* **13**, 378–386 (2015). 82. Erbe, C., Duncan, A., Hawkins, L., Terhune, J. M. & Thomas, J. A. Introduction to Acoustic Terminology and Signal Processing. in *Exploring Animal Behavior Through Sound: Volume* **1**111–152 (Springer, 2022). 83. Nieukirk, S. L. *et al.* Sounds from airguns and fin whales recorded in the mid-Atlantic Ocean,

1999–2009. The Journal of the Acoustical Society of America 131, 1102–1112 (2012).
84. McCauley, R. D. et al. Widely used marine seismic survey air gun operations negatively impact zooplankton. Nat Ecol Evol 1, 1–8 (2017).
85. Mann, D. et al. Hearing Loss in Stranded Odontocete Dolphins and Whales. PLOS ONE 5, e13824 (2010).

86. Kavanagh, A. S., Nykänen, M., Hunt, W., Richardson, N. & Jessopp, M. J. Seismic surveys reduce cetacean sightings across a large marine ecosystem. *Sci Rep* 9, 19164 (2019).
87. Castellote, M. & Llorens, C. Review of the Effects of Offshore Seismic Surveys in Cetaceans: Are Mass Strandings a Possibility? in *The Effects* of *Noise on Aquatic Life II* (eds. Popper, A. N. & Hawkins, A.) 133–143 (Springer New York, 2016).
88. Lucke, K., Siebert, U., Lepper, P. A. & Blanchet, M.-A. Temporary shift in masked hearing thresholds in a harbor porpoise (Phocoena phocoena) after exposure to seismic airgun stimuli. *The Journal of the Acoustical Society of America* 125, 4060–4070 (2009).

89. Pirotta, E., Brookes, K. L., Graham, I. M. & Thompson, P. M. Variation in harbour porpoise activity in response to seismic survey noise. *Biology Letters* **10**, 20131090 (2014).

90. Gordon, J. C. D. *et al.* A Review of the Effects of Seismic Survey on Marine Mammals. *Marine Technology Society Journal* 37, (2003).
91. Stone, C. J. *The effects of seismic activity on marine mammals in UK waters*, 1998-2000. 74 https://data.jncc.gov.uk/data/bf3ea885-e5c5-

4088-956b-4f5ff9ca0b56/JNCC-Report-323-FINAL-WEB.pdf (2003). 92. Stone, C. J., Hall, K., Mendes, S. & Tasker, M.

L. The effects of seismic operations in UK waters: analysis of Marine Mammal Observer data. *Journal of Cetacean Research and Management* 16 (2017).

93. Dunlop, R. A. *et al.* The behavioural response of migrating humpback whales to a full seismic airgun array. *Proceedings of the Royal Society B: Biological Sciences* 284, 20171901 (2017).
94. McCauley, R. D. *et al.* MARINE SEISMIC SURVEYS— A STUDY OF ENVIRONMENTAL IMPLICATIONS. *The APPEA Journal* 40, 692–708 (2000). 95. Wisniewska, D. M. et al. Ultra-High Foraging Rates of Harbor Porpoises Make Them Vulnerable to Anthropogenic Disturbance. *Current Biology* **26**, 1441–1446 (2016).

96. Nelms, S. E., Piniak, W. E. D., Weir, C. R. & Godley, B. J. Seismic surveys and marine turtles: An underestimated global threat? *Biological Conservation* **193**, 49–65 (2016).

97. Soto, N. A. *et al.* Anthropogenic noise causes body malformations and delays development in marine larvae. *Sci Rep* **3**, 1–5 (2013).
98. Guerra, A., González, Á. & Rocha, F. A review of records of giant squid in the north-eastern Atlantic and severe injuries in Architeuthis dux stranded after acoustic exploration. *ICES CM*

2004, (2004).

99. Solé, M., Monge, M., André, M. & Quero, C. A proteomic analysis of the statocyst endolymph in common cuttlefish (Sepia officinalis): an assessment of acoustic trauma after exposure to sound. *Scientific Reports* **9**, 9340 (2019).

100. Day, R. D., McCauley, R. D., Fitzgibbon, Q. P., Hartmann, K. & Semmens, J. M. Seismic air guns damage rock lobster mechanosensory organs and impair righting reflex. *Proceedings* of the Royal Society B: Biological Sciences **286**, 20191424 (2019).

101. André, M. et al. Low-frequency sounds induce acoustic trauma in cephalopods. Frontiers in Ecology and the Environment 9, 489–493 (2011).
102. Davidsen, J. G. et al. Effects of sound exposure from a seismic airgun on heart rate, acceleration and depth use in free-swimming Atlantic cod and saithe. Conservation Physiology 7, coz020 (2019).

103. Sierra-Flores, R., Atack, T., Migaud, H. & Davie, A. Stress response to anthropogenic noise in Atlantic cod Gadus morhua L. *Aquacultural Engineering* **67**, 67–76 (2015).

104. Engås, A. & Løkkeborg, S. Effects of seismic shooting and vessel-generated noise on fish behaviour and catch rates. *Bioacoustics* **12**, 313–316 (2002).

105. Løkkeborg, S., Ona, E., Vold, A. & Salthaug, A. Sounds from seismic air guns: gear- and species-specific effects on catch rates and fish distribution. *Can. J. Fish. Aquat. Sci.* **69**, 1278–1291 (2012).

106. Slotte, A., Hansen, K., Dalen, J. & Ona, E. Acoustic mapping of pelagic fish distribution and abundance in relation to a seismic shooting area off the Norwegian west coast. *Fisheries Research* **67**, 143–150 (2004).

107. Hassel, A. et al. Reaction of sand eel to seismic shooting: A field experiment and fishery statistics study. https://www.iqoe.org/ library/15972 (2003). 108. Hassel, A. *et al.* Influence of seismic shooting on the lesser sandeel (Ammodytes marinus). *ICES Journal of Marine Science - ICES J MAR SCI* **61**, 1165–1173 (2004).

109. Merchant, N. D. & Robinson, S. Abatement of underwater noise pollution from pile-driving and explosions in UK waters, in vol. 12 (2019). 110. Dähne, M. et al. Effects of pile-driving on harbour porpoises (Phocoena phocoena) at the first offshore wind farm in Germany. Environmental Research Letters 8, 025002 (2013). 111. Genesis Oil and Gas & Consultants. Review and Assessment of Underwater Sound Produced from Oil and Gas Sound Activities and Potential Reporting Requirements under the Marine Strategy Framework Directive. https://assets.publishing. service.gov.uk/government/uploads/system/ uploads/attachment_data/file/851545/Review_ and_Assessment_of_underwater_sound_produced_from_oil_and_gas_sound_activities. pdf (2011).

112. Fowler, A. M. *et al.* Environmental benefits of leaving offshore infrastructure in the ocean. *Frontiers in Ecology and the Environment* **16**, 571–578 (2018).

113. MacIntosh, A., Dafforn, K., Penrose, B., Chariton, A. & Cresswell, T. Ecotoxicological effects of decommissioning offshore petroleum infrastructure: A systematic review. *Critical Reviews in Environmental Science and Technology* **52**, 3283–3321 (2022).

114. Cantle, P. & Bernstein, B. Air emissions associated with decommissioning California's offshore oil and gas platforms. *Integrated Environmental Assessment and Management* **11**, 564–571 (2015). 115. Coolen, J. W. P. *et al.* Ecological implications of removing a concrete gas platform in the North Sea. *Journal of Sea Research* **166**, 101968 (2020). 116. Stap, T., Coolen, J. W. P. & Lindeboom, H. J. Marine Fouling Assemblages on Offshore Gas Platforms in the Southern North Sea: Effects of Depth and Distance from Shore on Biodiversity. *PLOS ONE* **11**, e0146324 (2016).

117. Ahiaga-Dagbui, D., Whyte, A. & Boateng, P. Costing and Technological Challenges of Offshore Oil and Gas Decommissioning in the UK North Sea. *Journal of Construction Engineering and Management* **143**, (2017).

118. Jørgensen, D. OSPAR's exclusion of rigs-toreefs in the North Sea. Ocean & Coastal Management **58**, 57–61 (2012).

OSPAR. OSPAR Decision 98/3 on the Disposal of Disused Offshore Installations. https://www.ospar.org/work-areas/oic/installations (1998).
 Fortune, I. S. & Paterson, D. M. Ecological best practice in decommissioning: a review of scientific research. *ICES Journal of Marine Science*

77, 1079-1091 (2020).

121. Tidbury, H. *et al.* Social network analysis as a tool for marine spatial planning: Impacts of decommissioning on connectivity in the North Sea. *Journal of Applied Ecology* **57**, 566–577 (2020). 122. Ekins, P., Vanner, R. & Firebrace, J. Decommissioning of offshore oil and gas facilities: A comparative assessment of different scenarios. *Journal of Environmental Management* **79**, 420–438 (2006)

123. Aslani, F., Zhang, Y., Manning, D., Valdez, L. C. & Manning, N. Additive and alternative materials to cement for well plugging and abandonment: A state-of-the-art review. *Journal of Petroleum Science and Engineering* **215**, 110728 (2022). 124. North Sea Transition Authority (NSTA). *UKCS Decommissioning Cost Estimate* 2022. https://www.nstauthority.co.uk/media/8321/decom_cost-estimate-2022_020822_final_v3.pdf (2022).

125. Hegmann, G. et al. Cumulative Effects Assessment Practitioners Guide. (1999).
126. Kirkfeldt, T. S. et al. Why cumulative impacts assessments of hydrocarbon activities in the Arctic fail to meet their purpose. *Reg Environ Change* 17, 725–737 (2017).

127. Pirotta, E. et al. Understanding the combined effects of multiple stressors: A new perspective on a longstanding challenge. *Science of The Total Environment* **821**, 153322 (2022).

128. Bindoff, N. L. et al. Changing ocean, marine ecosystems, and dependent communities. *IPCC special report on the ocean and cryosphere in a changing climate* 477–587 (2019).

129. Gissi, E. et al. A review of the combined effects of climate change and other local human stressors on the marine environment. *Science of The Total Environment* **755**, 142564 (2021).
130. Jackson, E. L., Davies, A. J., Howell, K. L., Kershaw, P. J. & Hall-Spencer, J. M. Future-proofing marine protected area networks for cold water coral reefs. *ICES Journal of Marine Science* **71**, 2621–2629 (2014).

131. Roberts, D. A. *et al.* Ocean acidification increases the toxicity of contaminated sediments. *Global Change Biology* **19**, 340–351 (2013).
132. Willsteed, E., Gill, A. B., Birchenough, S. N. R. & Jude, S. Assessing the cumulative environmental effects of marine renewable energy developments: Establishing common ground. *Science of The Total Environment* **577**, 19–32 (2017).
133. Laffoley, D. *et al.* Chapter 29 - Marine Protected Areas. in *World Seas: An Environmental Evaluation* (Second Edition) (ed. Sheppard, C.)
549–569 (Academic Press, 2019). doi:https://doi. org/10.1016/B978-0-12-805052-1.00027-9.
134. Roberts, C. M., Bohnsack, J. A., Gell, F., Hawkins, J. P. & Goodridge, R. Effects of Marine Reserves on Adjacent Fisheries. *Science* **294**, 1920–1923 (2001).

135. Ban, N. C. *et al.* Well-being outcomes of marine protected areas. *Nature Sustainability* **2**, 524–532 (2019).

136. Sheehan, E. V. *et al.* Rewilding of Protected Areas Enhances Resilience of Marine Ecosystems to Extreme Climatic Events. *Frontiers in Marine Science* **8**, (2021).

137. Gell, F. R. & Roberts, C. M. Benefits beyond boundaries: the fishery effects of marine reserves. *Trends in Ecology & Evolution* **18**, 448–455 (2003).

138. Convention on Biological Diversity. Final text of Kunming-Montreal Global Biodiversity Framework. https://prod.drupal.www.infra.cbd. int/sites/default/files/2022-12/221222-CBD-PressRelease-COP15-Final.pdf (2022).

139. JNCC. UK Marine Protected Area Network Statistics. https://jncc.gov.uk/our-work/uk-marine-protected-area-network-statistics/ (2022). 140. North Sea Transition Authority (NSTA). Offshore Petroleum Licensing Rounds. https:// www.nstauthority.co.uk/licensing-consents/ licensing-rounds/offshore-petroleum-licensing-rounds/#tabs (2022).

141. Guidelines for applying the IUCN protected area management categories to marine protected areas. (IUCN).

142. Stolton, S., Shadie, P., & Dudley, N. *IUCN* WCPA Best Practice Guidance on Recognising Protected Areas and Assigning Management Categories and Governance Types.
143. Burdon, D., Barnard, S., Boyes, S. J. & Elliott, M. Oil and gas infrastructure decommissioning in marine protected areas: System complexity, analysis and challenges. *Marine Pollution Bulletin* **135**, 739–758 (2018).

144. Marine Management Organisation. The Dogger Bank Special Area of Conservation (Specified Area) Bottom Towed Fishing Gear Byelaw 2022. https://www.gov.uk/government/publications/ the-dogger-bank-special-area-of-conservationspecified-area-bottom-towed-fishing-gear-byelaw-2022 (2022).

145. JNCC. English Highly Protected Marine Areas. https://jncc.gov.uk/our-work/english-highly-protected-marine-areas/ (2022).

146. Scottish Government. Highly Protected Marine Areas (HPMAs) - site selection: draft guidelines. https://www.gov.scot/publications/ draft-guidelines-identification-highly-protected-marine-areas-hpmas-scotlands-seas/ (2022). 147. Marine Conservation Society & Rewilding Britain. Marine Conservation Society & Rewilding Britain. (2022) Blue carbon: Ocean-based solutions to fight the climate crisis. A report by the Marine Conservation Society and Rewilding Britain. (2022).

148. Grorud-Colvert, K. *et al.* The MPA Guide: A framework to achieve global goals for the ocean. *Science* **373**, eabf0861 (2021).

149. Santo, E. M. D. Assessing public "participation" in environmental decision-making: Lessons learned from the UK Marine Conservation Zone (MCZ) site selection process. *Marine Policy* **64**, 91–101 (2016).

150. Engel, M. T. & Vaske, J. J. Balancing public acceptability and consensus regarding marine protected areas management using the Potential for Conflict Index2. *Marine Policy* **139**, 105042 (2022).

151. Gies, Erica. Canada Has New Rules Governing Its Marine Protected Areas. Do They Go Far Enough? *Hakai Magazine* https://hakaimagazine. com/news/canada-has-new-rules-governing-itsmarine-protected-areas-do-they-go-far-enough/ (2019).

152. DEFRA. Inner Silver Pit South: Consultation factsheet for candidate Highly Protected Marine Area (HPMA). https://consult.defra.gov.uk/hpma/ consultation-on-highly-protected-marine-areas/ supporting_documents/ (2022).
153. Gamble, C. et al. Seagrass Restoration Handbook: UK and Ireland. in (Zoological Society)

of London, 2021).

154. Fodrie, F. J. et al. Oyster reefs as carbon sources and sinks. Proceedings of the Royal Society B: Biological Sciences 284, 20170891 (2017).
155. Green, A. E., Unsworth, R. K. F., Chadwick, M. A. & Jones, P. J. S. Historical Analysis Exposes Catastrophic Seagrass Loss for the United Kingdom. Frontiers in Plant Science 12, (2021).
156. Lovelock, C. E. & Reef, R. Variable Impacts of Climate Change on Blue Carbon. One Earth 3, 195–211 (2020).

157. Climate Change Committee. Briefing: Blue Carbon-March 2022 Climate Change Committee. https://www.theccc.org.uk/publication/briefing-blue-carbon/ (2022).

158. Costa, M. & Macreadie, P. The Evolution of Blue Carbon Science. Wetlands 42, (2022).
159. Claes, J., Hopman, D., Jaeger, G. & Rogers, M. Blue carbon: The potential of coastal and oceanic climate action. (2022).

160. Macreadie, P. I. et al. Blue carbon as a natural climate solution. *Nature Reviews Earth & Environment* **2**, 826–839 (2021).

161. Burden, Annette & Clilverd, Hannah. Moving towards inclusion of coastal wetlands in the UK LULUCF inventory: rapid assessment of activity data availability. 61 (2022).

162. Krause-Jensen, D. et al. Sequestration of

macroalgal carbon: the elephant in the Blue Carbon room. *Biology Letters* **14**, 20180236 (2018). 163. Cullen-Unsworth, L. C. & Unsworth, R. K. Strategies to enhance the resilience of the world's seagrass meadows. *Journal of Applied Ecology* **53**, 967–972 (2016).

164. Hiraishi, T. *et al.* 2013 supplement to the 2006 IPCC guidelines for national greenhouse gas inventories: Wetlands. *IPCC, Switzerland* (2014).

165. Austin, W., Smeaton, C., Houston, A. & Balke, T. Scottish saltmarsh, sea-level rise, and the potential for managed realignment to deliver blue carbon gains. (2022).

166. Smeaton, C. *et al.* Using citizen science to estimate surficial soil Blue Carbon stocks in Great British saltmarshes. *Frontiers in Marine Science* 1461 (2022).

167. Boorman, L. Saltmarsh Review. An overview of coastal saltmarshes, their dynamic and sensitivity characteristics for conservation and management. https://data.jncc.gov.uk/data/4c1a28e7-de13-4ff5-b7c8-088e879e5a1a/JNCC-Report-334-FINAL-WEB.pdf (2003).

168. Davy, A., Bakker, J. & Figueroa, M. Human modification of European salt marshes. *Human impacts on salt marshes: a global perspective. University of California Press, Berkeley, California, USA* 311–336 (2009).

169. Jones, B. L. & Unsworth, R. K. F. The perilous state of seagrass in the British Isles. *Royal Society Open Science* **3**, 150596.

170. Arias-Ortiz, A. *et al.* A marine heatwave drives massive losses from the world's largest seagrass carbon stocks. *Nature Climate Change* **8**, 338–344 (2018).

171. Porter, J. et al. Blue carbon audit of Orkney waters. https://data.marine.gov.scot/dataset/ blue-carbon-audit-orkney-waters (2020). 172. Austin, W., Turrell, W. & Tilbrook, C. A brief history of Scottish blue carbon science and the Scottish Blue Carbon Forum: Where next? in. 173. Burrows, M. et al. Assessment of carbon capture and storage in natural systems within the English North Sea (Including within Marine Protected Areas). (2021).

174. Mariani, G. *et al.* Let more big fish sink: Fisheries prevent blue carbon sequestration half in unprofitable areas. *Science Advances* **6**, eabb4848.

175. Pershing, A. J., Christensen, L. B., Record, N. R., Sherwood, G. D. & Stetson, P. B. The Impact of Whaling on the Ocean Carbon Cycle: Why Bigger Was Better. *PLOS ONE* **5**, e12444 (2010). 176. Christianson, A. B. *et al.* The promise of blue carbon climate solutions: where the science supports ocean-climate policy. *Frontiers in Marine*

Science 589 (2022).

177. Durfort, A. *et al.* Recovery of carbon benefits by overharvested baleen whale populations is threatened by climate change. *Proceedings of the Royal Society B: Biological Sciences* **289**, 20220375 (2022).

 Tulloch, V. J. D., Plagányi, É. E., Brown, C., Richardson, A. J. & Matear, R. Future recovery of baleen whales is imperiled by climate change. *Global Change Biology* **25**, 1263–1281 (2019).
 Bijma, J., Pörtner, H.-O., Yesson, C. & Rogers, A. D. Climate change and the oceans – What does the future hold? *Marine Pollution Bulletin* **74**, 495–505 (2013).

180. Wright, P., Pinnegar, J. & Fox, C. Impacts of climate change on fish, relevant to the coastal and marine environment around the UK. 354–381 https://www.mccip.org.uk/sites/default/files/2021-07/16_fish_2020.pdf (2020).
181. Gormley, K. *et al.* Connectivity and Dispersal Patterns of Protected Biogenic Reefs: Implications for the Conservation of Modiolus modiolus (L.) in the Irish Sea. *PLOS ONE* **10**, e0143337 (2015).

182. Hiscock, K. Exploring Britain's Hidden World: A Natural History of Seabed Habitats. (2018). doi:10.2307/j.ctv2lr3pxc.
183. Edwards, M. et al. Plankton, jellyfish and climate in the North-East Atlantic. MCC/P Sci. Rev 2020. 322–353 (2020).

184. Fromentin JM & Planque B. Calanus and environment in the eastern North Atlantic. II. Influence of the North Atlantic Oscillation on C. finmarchicus and C. helgolandicus. *Mar Ecol Prog Ser* **134**, 111–118 (1996).

185. Engelhard, G. H., Righton, D. A. & Pinnegar, J. K. Climate change and fishing: a century of shifting distribution in North Sea cod. *Global Change Biology* **20**, 2473–2483 (2014).

186. Evans, P. G. H. & Waggitt, J. J. Impacts of climate change on marine mammals, relevant to the coastal and marine environment around the UK (MCCIP Science Review 2020). https://research. bangor.ac.uk/portal/files/37579599/EvansWaggitt_MCCIP1_Publication.pdf (2020). 187. Vezzulli, L. et al. Climate influence on Vibrio and associated human diseases during the

past half-century in the coastal North Atlantic. Proceedings of the National Academy of Sciences **113**, E5062–E5071 (2016).

188. Walsh, J. E. et al. The high latitude marine heat wave of 2016 and its impacts on Alaska. Bull. Am. Meteorol. Soc 99, S39–S43 (2018).
189. IPCC. Climate change 2014: Synthesis report. Contribution of working groups I, II and III to the Fifth Assessment Report of the Intergovernmental Panel on Climate Change [Core Writing Team, R.K. Pachauri and L.A. Meyer (eds.)]. 151 https:// www.ipcc.ch/site/assets/uploads/2018/02/ SYR_AR5_FINAL_full.pdf (2014). 190, Mahaffey, C., Palmer, M., Greenwood, N. & Sharples, J. Impacts of climate change on dissolved oxygen concentration relevant to the coastal and marine environment around the UK. MCCIP Science Review 31-53 (2020). 191. Smith, K. E. et al. Biological Impacts of Marine Heatwayes, Annu, Rev. Mar. Sci. (2023) doi:10.1146/annurev-marine-032122-121437. 192, Oliver, E. C. J. et al. Marine Heatwaves, Annu. Rev. Mar. Sci. 13, 313-342 (2021). 193. Bell, J. J. et al. Marine heat waves drive bleaching and necrosis of temperate sponges. Current Biology 33, 158-163.e2 (2023). 194, León, P. et al. Relationship between shell integrity of pelagic gastropods and carbonate chemistry parameters at a Scottish Coastal Observatory monitoring site. ICES Journal of Marine Science 77, 436-450 (2020).

195. Findlay, H. *et al.* Climate change impacts on ocean acidification relevant to the UK and Ireland. *MCCIP Science Review 2* (2022).

196. Wolf, J., Woolf, D. & Bricheno, L. Impacts of climate change on storms and waves relevant to the coastal and marine environment around the UK. *MCCIP Science Review* **2020**, 132–157 (2020).

197. Vanem, E. & Bitner-Gregersen, E. M. Stochastic modelling of long-term trends in the wave climate and its potential impact on ship structural loads. *Applied Ocean Research* **37**, 235–248 (2012).

198. Bitner-Gregersen, E. M., Eide, L. I., Hørte, T. & Skjong, R. Potential Impact of Climate Change on Design of Ship and Offshore Structures. in Ship and Offshore Structure Design in Climate Change Perspective 43–52 (Springer Berlin Heidelberg, 2013). doi:10.1007/978-3-642-34138-0_5.
199. Thompson, R. C. et al. Lost at Sea: Where Is All the Plastic? Science **304**, 838–838 (2004).
200. Stafford, R. & Jones, P. J. S. Viewpoint – Ocean plastic pollution: A convenient but distracting truth? Marine Policy **103**, 187–191 (2019).
201. Ford, H. V. et al. The fundamental links between climate change and marine plastic pollution. Science of The Total Environment **806**, 150392 (2022).

 Bergmann, M. et al. Plastic pollution in the Arctic. Nat Rev Earth Environ 3, 323–337 (2022).
 Wyllie, J. Oil industry dumping tons of microplastics into North Sea each year. Press and Journal (2018).

204. Knutsen, H. *et al.* Microplastic accumulation by tube-dwelling, suspension feeding polychaetes from the sediment surface: A case study from the Norwegian Continental Shelf. Marine Environmental Research **161**, 105073 (2020). 205. La Beur, L. *et al.* Baseline Assessment of Marine Litter and Microplastic Ingestion by Cold-Water Coral Reef Benthos at the East Mingulay Marine Protected Area (Sea of the Hebrides, Western Scotland). *Frontiers in Marine Science* **6**, (2019).

206. Wright, S. L., Rowe, D., Thompson, R. C. & Galloway, T. S. Microplastic ingestion decreases energy reserves in marine worms. *Current Biology* **23**, R1031–R1033 (2013).

207. Roman, L., Schuyler, Q., Wilcox, C. & Hardesty, B. D. Plastic pollution is killing marine megafauna, but how do we prioritize policies to reduce mortality? *Conservation Letters* **14**, e12781 (2021).

208. Adyel, T. M. & Macreadie, P. I. Plastics in blue carbon ecosystems: a call for global cooperation on climate change goals. *The Lancet Planetary Health* **6**, e2–e3 (2022).

209, Smith, M., Love, D. C., Rochman, C. M. & Neff, R. A. Microplastics in Seafood and the Implications for Human Health. Current Environmental Health Reports 5, 375-386 (2018). 210. Bauer, F. & Fontenit, G. Plastic dinosaurs -Digging deep into the accelerating carbon lock-in of plastics, Energy Policy 156, 112418 (2021). 211. Carpenter, S. Why The Oil Industry's \$400 Billion Bet On Plastics Could Backfire, Forbes https://www.forbes.com/sites/scottcarpenter/2020/09/05/why-the-oil-industrys-400-billion-bet-on-plastics-could-backfire/ (2020). 212, Lo, J. Plastics resolution tees up battle over oil industry's plan B, Climate Home News.. Climate Home News https://www.climatechangenews.com/2022/03/14/plastics-resolution-teesup-battle-over-oil-industrys-plan-b/ (2022). 213. Oceana. The Cost of Amazon's Plastic Denial on the World's Oceans. https://oceana.org/ reports/the-cost-of-amazons-plastic-denial/ (2022).

214. BP. BP Energy Outlook – 2018 edition. 125 (2018).

215. Shell. 4 Segment information - Shell Annual Report 2020. https://reports.shell.com/annual-report/2020/consolidated-financial-statements/ notes/4-segment-information.php (2021). 216. International Energy Agency. *The Future of Petrochemicals*. 132 https://iea.blob.core.windows.net/assets/bee4ef3a-8876-4566-98cf-7a130c013805/The_Future_of_Petrochemicals. pdf (2018).

217. BEIS. UK Offshore Energy Strategic Environmental Assessment 4 (OESEA4). https:// www.gov.uk/government/consultations/uk-offshore-energy-strategic-environmental-assessment-4-oesea4 (2022).

218. CIEEM. The Guidelines for Ecological Impact Assessment in the UK and Ireland. https://cieem. net/wp-content/uploads/2018/08/ECIA-Guidelines-2018-Terrestrial-Freshwater-Coastal-and-Marine-V11.pdf (2018).
219. Barker, A. & Jones, C. A critique of the performance of EIA within the offshore oil and gas sector. *Environmental Impact Assessment Review* 43, 31–39 (2013).
220. Hancox, E. QUALITY REVIEW OF OFF-SHORE PETROLEUM DEVELOPMENT ENVI-

RONMENTAL STATEMENTS AGAINST THE EIA DIRECTIVE. 50 (2019). 221. Clark, M. R., Durden, J. M. & Christiansen, S. Environmental Impact Assessments for deep-sea mining: Can we improve their future effective-

ness? Marine Policy **114**, (2020). 222. OSPAR. Status Assessment 2022 - Deep-sea sponge aggregations. https://oap.ospar.org/en/ ospar-assessments/committee-assessments/ biodiversity-committee/status-assesments/ deep-sea-sponge-aggregations/ (2022). 223. OPRED. Environmental Statement Summary - Alligin Development. https://assets.publishing. service.gov.uk/government/uploads/system/uploads/attachment_data/file/791454/Alligin_Development.pdf (2018).

224. BP. BP announces first oil from Alligin field, west of Shetland | News and insights | Home. *bp global* https://www.bp.com/en/global/corporate/ news-and-insights/press-releases/bp-announces-first-oil-from-alligin-field.html (2020). 225. BEIS & OPRED. Offshore Energy Strategic Environmental Assessment (SEA): An overview of the SEA process. https://www.gov.uk/guidance/ offshore-energy-strategic-environmental-assessment-sea-an-overview-of-the-sea-process (2023).

226. Currie, D. R. & Isaacs, L. R. Impact of exploratory offshore drilling on benthic communities in the Minerva gas field, Port Campbell, Australia. *Marine Environmental Research* **59**, 217–233 (2004).

227. Ellis, J., Fraser, G. & J, R. Discharged drilling waste from oil and gas platforms and its effects on benthic communities. *Marine Ecology Progress Series* **456**, 285–302 (2012).

228. Gates, A. R. & Jones, D. O. B. Recovery of Benthic Megafauna from Anthropogenic Disturbance at a Hydrocarbon Drilling Well (380 m Depth in the Norwegian Sea). *PLOS ONE* **7**, e44114 (2012).

229. Stein J E, Reichert W L, & Varanasi U. Molecular epizootiology: assessment of exposure to genotoxic compounds in teleosts. *Environmental Health Perspectives* **102**, 19–23 (1994). 230. Gerrard, S., Grant, A., Marsh, R. & London, C. Drill cuttings piles in the North Sea: management options during platform decommissioning. *Centre for Environmental Risk, Res. Rpt* (1999).
231. Helm, R. C. *et al.* Overview of effects of oil spills on marine mammals. *Handbook of oil spill science and technology* 455–475 (2014).
232. Venn-Watson, S. *et al.* Adrenal Gland and Lung Lesions in Gulf of Mexico Common Bottlenose Dolphins (Tursiops truncatus) Found Dead following the Deepwater Horizon Oil Spill. *PLOS ONE* 10, e0126538 (2015).

233. OSPAR. Precautionary Principle. https:// www.ospar.org/convention/principles/precautionary-principle (2022).

234. Beyond Oil and Gas Alliance (2022). https:// beyondoilandgasalliance.com/who-we-are/ (2022).

235. Linde, L., Sanchez, F., Mete, G. & Lindberg, A. North Sea oil and gas transition from a regional and global perspective, (2022). 236. NSW Government, NSW Government rules out commercial offshore exploration and mining. https://www.nsw.gov.au/media-releases/offshore-exploration-mining (2022). 237. Government of Canada. Protection Standards to better conserve our oceans, https:// www.dfo-mpo.gc.ca/oceans/mpa-zpm/standards-normes-eng.html (2022). 238, Kapoor, A., Fraser, G. S. & Carter, A. Marine conservation versus offshore oil and gas extraction: Reconciling an intensifying dilemma in Atlantic Canada. The Extractive Industries and Society 8, 100978 (2021).

239. Fisheries and Oceans Canada. Backgrounder: Laurentian Channel Marine Protected Area. https://www.canada.ca/en/fisheries-oceans/ news/2019/04/backgrounder-laurentian-channel-marine-protected-area.html (2019). 240. Office of National Marine Sanctuaries. Regulations. https://sanctuaries.noaa.gov/protect/ regulations/ (No date).

241. Papahānaumokuākea Marine National Monument. Papahānaumokuākea Marine National Monument Permitting. https://www. papahanaumokuakea.gov/permit/welcome.html (No date).

242. Great Barrier Reef Marine Park Authority. Activities and use. https://www2.gbrmpa.gov.au/ our-work/managing-activities-and-use/activities-use (2022).

243. Jaspars, M. et al. The marine biodiscovery pipeline and ocean medicines of tomorrow.
Journal of the Marine Biological Association of the United Kingdom 96, 151–158 (2016).
244. Hyder, K., Maravelias, C. D., Kraan, M., Radford, Z. & Prellezo, R. Marine recreational fisheries

 – current state and future opportunities. *ICES Journal of Marine Science* 77, 2171–2180 (2020).
 245. White, M. P., Elliott, L. R., Gascon, M.,
 Roberts, B. & Fleming, L. E. Blue space, health and well-being: A narrative overview and synthesis of potential benefits. *Environmental Research* 191, 110169 (2020).

246. Venegas-Li, R. *et al.* Global assessment of marine biodiversity potentially threatened by offshore hydrocarbon activities. *Global Change Biology* **25**, 2009–2020 (2019).
247. Gattuso, J.-P. *et al.* Ocean solutions to address climate change and its effects on marine

ecosystems. Frontiers in Marine Science 337 (2018).

248. IAMMWG, C. C. & Siemensma, M. A Conservation Literature Review for the Harbour Porpoise (Phocoena phocoena). *JNCC Report* (2015). 249. Evans, P. & Waggitt, J. Impacts of climate change on Marine Mammals, relevant to the coastal and marine environment around the UK. (2020).

250. HELCOM. Red List of Baltic Sea underwater biotopes, habitats and biotope complexes. (2013).
251. Borrell, A. PCB and DDT in blubber of cetaceans from the northeastern north Atlantic. Marine Pollution Bulletin 26, 146–151 (1993).
252. Law, R. J. & Whinnett, J. A. Polycyclic aromatic hydrocarbons in muscle tissue of harbour porpoises (Phocoena phocoena) from UK waters. Marine Pollution Bulletin 24, 550–553 (1992).
253. Heuvel-Greve, M. J. van den et al. Polluted porpoises: Generational transfer of organic contaminants in harbour porpoises from the southern North Sea. Science of The Total Environment 796, 148936 (2021).

254. Graham, I. M. et al. Harbour porpoise responses to pile-driving diminish over time. Royal Society Open Science 6, 190335 (2019).
255. Todd, V. L., Williamson, L. D., Couto, A. S., Todd, I. B. & Clapham, P. J. Effect of a new offshore gas platform on harbor porpoises in the Dogger Bank. Marine Mammal Science 38, 1609–1622 (2022).

256. Jarvela Rosenberger, A. L., MacDuffee, M., Rosenberger, A. G. J. & Ross, P. S. Oil Spills and Marine Mammals in British Columbia, Canada: Development and Application of a Risk-Based Conceptual Framework. *Archives of Environmental Contamination and Toxicology* **73**, 131–153 (2017).

257. Helm, R. C. *et al.* Overview of Effects of Oil Spills on Marine Mammals. in *Handbook of Oil Spill Science and Technology* 455–475 (2014). doi:10.1002/9781118989982.ch18. 258. Williams, R. *et al.* Levels of polychlorinated biphenyls are still associated with toxic effects in harbor porpoises (Phocoena phocoena) despite having fallen below proposed toxicity thresholds. *Environmental Science & Technology* **54**, 2277-2286 (2020).

259. Santos, M. & Pierce, G. The diet of harbour porpoise (Phocoena phocoena) in the Northeast Atlantic. *Oceanogr Mar Biol Annu Rev* **41**, 355–390 (2003).

260. Hogg, M. et al. Deep-sea sponge grounds: reservoirs of biodiversity. UNEP-WCMC biodiversity series **32**, 1–86 (2010).

261. Lea-Anne Henry & Roberts, J. Applying the OSPAR habitat definitions of deep-sea sponge aggregations to verify suspected records of the habitat in UK waters, 508 (2014).

262. Cathalot, C. *et al.* Cold-water coral reefs and adjacent sponge grounds: hotspots of benthic respiration and organic carbon cycling in the deep sea. *Frontiers in Marine Science* **2**, (2015). 263. JNCC. North-east Faroe-Shetland Channel MPA: Supplementary Advice on the Conservation Objectives (SACO). https://data.jncc. gov.uk/data/91754596-aa1e-4a53-b45daa92806eb61c/NEFSC-3-SACO-v1.0.pdf (2018). 264. Howell, K., Davies, J. & Narayanaswamy, B. Identifying deep sea megafaunal epibenthic assemblages for use in habitat mapping and marine protected area network design. *Journal* of the Marine Biological Association of the United Kinadom **90**, 33–68 (2010).

265. ICES. A suggestive list of deep-water VMEs and their characteristic taxa. https://www.ices. dk/data/Documents/VME/VMEs%20and%20 their%20taxa.pdf (2020).

266. ICES. ICES/NAFO JOINT WORKING GROUP ON DEEP-WATER ECOLOGY (WGDEC). file:///C:/ Users/owner/Downloads ICESNAFOJointWorkingGrouponDeepwaterEcologyWGDEC_Republished.pdf (2020).

267. Indraningrat, A. A. G., Smidt, H. & Sipkema, D. Bioprospecting Sponge-Associated Microbes for Antimicrobial Compounds. *Marine Drugs* **14**, (2016).

268. Cooley, S. et al. Oceans and coastal ecosystems and their services In: in Climate Change 2022: Impacts, adaptation and vulnerability. Contribution of the WGII to the 6th assessment report of the intergovernmental panel on climate change IPCC AR6 WGII (Cambridge University Press, 2022).

269. Daniel O. B. Jones, Ian R. Hudson, & Brian J. Bett. Effects of physical disturbance on the cold-water megafaunal communities of the Faroe–Shetland Channel. *Mar Ecol Prog Ser* **319**, 43–54 (2006).

270. Tjensvoll I, Kutti T, Fosså JH, & Bannister RJ. Rapid respiratory responses of the deep-water sponge Geodia barretti exposed to suspended sediments. *Aquat Biol* **19**, 65–73 (2013).

271. Henry, L.-A., Harries, D., Kingston, P. & Roberts, J. M. Historic scale and persistence of drill cuttings impacts on North Sea benthos. *Marine Environmental Research* **129**, 219–228 (2017).
272. BBC News. Cambo oil field project 'could jeopardise deep sea life'. *BBC News* (2021).
273. SICCAR POINT ENERGY. 2021. *Cambo Oil Field, UKCS Blocks* 204/4a, 204/5a, 204/9a and 204/10a Environmental Impact Assessment (EIA). https://assets.publishing.service.gov.uk/government/uploads/system/uploads/attachment_data/file/991817/D-4261-2021_-_ES.pdf (2021).

274. Webster, L. *et al.* Monitoring of Polycyclic Aromatic Hydrocarbons (PAHs) in Scottish Deepwater environments. *Marine Pollution Bulletin* **128**, 456–459 (2018).

275. Luter, H. M. *et al*. The Effects of Crude Oil and Dispersant on the Larval Sponge Holobiont. *mSystems* **4**, e00743-19 (2019).

276. Kahn, A. S., Yahel, G., Chu, J. W. F., Tunnicliffe, V. & Leys, S. P. Benthic grazing and carbon sequestration by deep-water glass sponge reefs. *Limnology and Oceanography* **60**, 78–88 (2015). 277. Guihen, D., White, M. & Lundälv, T. Temperature shocks and ecological implications at a cold-water coral reef. *Marine Biodiversity Records* **5**, (2012).

278. OSPAR Commission. Background Document for Ocean quahog Arctica islandica. https:// qsr2010.ospar.org/media/assessments/Species/ P00407_Ocean_quahog.pdf (2010). 279. JNCC and Natural England. Review of the MCZ Features of Conservation Importance. https://data.jncc.gov.uk/data/94f961af-0bfc-4787-92d7-0c3bcf0fd083/MCZ-review-foci-201605-v7.0.pdf (2016).

280. Garcia, S. et al. Protecting the North Sea: Holderness. 32 (2019).

281. Department of Agriculture, Environment and Rural Affairs. Conservation Objectives and Potential Management Options: Outer Belfast Lough Marine Conservation Zone (MCZ). https://niopa. qub.ac.uk/bitstream/NIOPA/5164/1/Conservation%20Objectives%20and%20Potential%20 Management%20Options%20-%20Outer%20 Belfast%20Lough%20MCZ_0.pdf (2016). 282. Hawes, J., Noble-James, T., Lozach, S., Archer-Rand, S., & Cunha, A. North East of Farnes

Deep Marine Conservation Zone (MCZ) Monitoring Report 2016.

283. Mazik, K, S. N. et al. A review of the recovery potential and influencing factors of relevance to the management of habitats and species within Marine Protected Areas around Scotland. (2015). 284. Offshore Petroleum Regulator for Environment and Decommissioning. Talbot Field Development. https://www.gov.uk/government/ publications/talbot-field-development (2022). 285. Steimle, F.W., Boehm, P.D., Zdanowicz, V.S., & Bruno, R.A. Organic and trace metal levels in ocean quahog, Arctica islandica Linne, from the Northwestern Atlantic. *FISHERY BULLETIN* **84**, (1986).

286. Tyler-Walters, H. & Hiscock, K. Arctica islandica lcelandic cyprine. In Tyler-Walters H. and Hiscock K. (eds) Marine Life Information Network: Biology and Sensitivity Key Information Reviews. Plymouth: Marine Biological Association of the United Kingdom. in (2017).

287. Ridgway, I. D. & Richardson, C. A. Arctica islandica: the longest lived non colonial animal known to science. *Reviews in Fish Biology and Fisheries* **21**, 297–310 (2011).

288. Butler, P. G., Wanamaker, A. D., Scourse, J. D., Richardson, C. A. & Reynolds, D. J. Variability of marine climate on the North Icelandic Shelf in a 1357-year proxy archive based on growth increments in the bivalve Arctica islandica. *Palaeogeography, Palaeoclimatology, Palaeoecology* **373**, 141–151 (2013).

289. Estrella-Martínez, J. et al. Reconstruction of Atlantic herring (Clupea harengus) recruitment in the North Sea for the past 455 years based on the 13 C from annual shell increments of the ocean quahog (Arctica islandica). *Fish and Fisheries* **20**, (2019).

290. Butler, P. G. *et al.* Is there a reliable taphonomic clock in the temperate North Atlantic? An example from a North Sea population of the mollusc Arctica islandica. *Palaeogeography*, *Palaeoclimatology*, *Palaeoecology* **560**, 109975 (2020).

291. Arellano-Nava, B. et al. Destabilisation of the Subpolar North Atlantic prior to the Little Ice Age. Nature Communications 13, 5008 (2022).
292. Stott, K. et al. The potential of Arctica islandica growth records to reconstruct coasta climate in north west Scotland, UK. Quaternary Science Reviews 29, 1602–1613 (2010).

293. Liehr, G. A., Zettler, M. L., Leipe, T. & Witt, G. The ocean quahog Arctica islandica L.: a bioindicator for contaminated sediments. *Marine Biology* **147**, 671–679 (2005).

294. OSPAR Commission. List of Threatened and/or Declining Species & Habitats. OSPAR Commission https://www.ospar.org/work-areas/ bdc/species-habitats/list-of-threatened-declining-species-habitats (2008).

295. Witbaard, R. & Bergman, M. J. N. The distribution and population structure of the bivalve Arctica islandica L. in the North Sea: what possible factors are involved? *Journal of Sea Research* **50**, 11–25 (2003).

296. Ballesta-Artero, I., Janssen, R., Meer, J. van der & Witbaard, R. Interactive effects of temperature and food availability on the growth of Arctica islandica (Bivalvia) juveniles. *Marine Environmental Research* **133**, 67–77 (2018).

297. Brey, T., Arntz, W. E., Pauly, D. & Rumohr, H.
Arctica (Cyprina) islandica in Kiel Bay (Western Baltic): growth, production and ecological significance. *Journal of Experimental Marine Biology* and Ecology **136**, 217-235 (1990).
298. JNCC. Faroe-Shetland Sponge Belt Nature Conservation Marine Protected Area: Data Confidence Assessment. https://data.jncc.
gov.uk/data/411ea794-b135-4877-9fc8-e3e-6c054eef9/FSSB-2-DataConfidenceAssessment-v5.0.pdf (2014).

299. Hopkins, C. R., Bailey, D. M. & Potts, T. Scotland's Marine Protected Area network: Reviewing progress towards achieving commitments for marine conservation. *Marine Policy* **71**, 44–53 (2016).

300. Solandt, J.-L., Pikesley, S. K., Trundle, C. & Witt, M. J. Revisiting UK Marine Protected Areas governance: A case study of a collaborative approach to managing an English MPA. Aquatic Conservation: Marine and Freshwater Ecosystems **30**, 1829–1835 (2020).

301. Kröncke, I. & Knust, R. The Dogger Bank: A special ecological region in the central North Sea. *Helgoländer Meeresuntersuchungen* **49**, 335–353 (1995).

302. Plumeridge, A. A. & Roberts, C. M. Conservation targets in marine protected area management suffer from shifting baseline syndrome: A case study on the Dogger Bank. *Marine Pollution Bulletin* **116**, 395–404 (2017).

303. JNCC. Southern North Sea MPA – Relevant Documentation & Conservation Advice 2019. https://hub.jncc.gov.uk/assets/206f2222-5c2 b-4312-99ba-d59dfd1dec1d#SouthernNorth-Sea-conservation-advice.pdf (2019).

304. JNCC. Progress towards completion of the UK network of marine Special Areas of Conservation for Annex I qualifying features. https://hub. jncc.gov.uk/assets/ab711067-5fc2-43f4-b690-4d6f277d5346 (2013).

305. Jak, R.G., Bos, O.G., Witbaard, R, & Lindeboom, H.J. Conservation objectives for Natura 2000 sites (SACs and SPAs) in the Dutch sector of the North Sea. (2009).

306. Eggleton, J. et al. Dogger Bank SCI 2014
Monitoring R&D Survey Report. (2017).
307. Diesing, M. et al. Understanding the marine environment: seabed habitat investigations of the Dogger Bank offshore draft SAC. (2009). 308. Jones EL *et al.* Patterns of space use in sympatric marine colonial predators reveal scales of spatial partitioning. *Mar Ecol Prog Ser* **534**, 235–249 (2015).

309. Cucknell, A.-C., Boisseau, O., Leaper, R., McLanaghan, R. & Moscrop, A. Harbour porpoise (Phocoena phocoena) presence, abundance and distribution over the Dogger Bank, North Sea, in winter. Journal of the Marine Biological Association of the United Kingdom **97**, 1455–1465 (2017). 310. Reid, J. B., Evans, P. G. & Northridge, S. P. Atlas of cetacean distribution in north-west European waters. (Joint Nature Conservation Committee, 2003).

311. JNCC. Supplementary Advice on Conservation Objectives for Dogger Bank Special Area of Conservation. https://data.jncc.gov.uk/ data/1422e961-edfb-40e8-b1ad-2eaf67cf21f0/ FSSB-3-SACO-V1.0.pdf (2018).

312. Erbe, C. *et al.* The Effects of Ship Noise on Marine Mammals—A Review. *Frontiers in Marine Science* **6**, (2019).

313. JNCC. Supplementary Advice on Conservation Objectives for East of Gannet and Montrose Fields Nature Conservation MPA [Online]. https:// data.jncc.gov.uk/data/7d1e751a-e082-405baad9-51eeaf53dd67/EGM-3-SACO-v1.0.pdf (2018).

314. JNCC. East of Gannet and Montrose Fields MPA. https://jncc.gov.uk/our-work/east-of-gannet-and-montrose-fields-mpa/#conservation-advice (2021).

315. North Sea Transition Authority (NSTA). NSTA. 33rd Petroleum Licensing Round, Southern North Sea: SNS Cluster Rationale [Online]. https://www.nstauthority.co.uk/media/8425/ sns-cluster-rationale-accessible-7-october.pdf (2022).

316. JNCC. Management Options Paper: EAST
OF GANNET AND MONTROSE FIELDS NATURE
CONSERVATION MARINE PROTECTED AREA
(MPA). https://data.jncc.gov.uk/data/18a1c6a27dc3-4ee5-b6fd-09f756d2d30c/EGM-4-ManagementOptionsPaper-v4.0.pdf (2014).
317. JNCC. East of Gannet and Montrose Fields
Nature Conservation MPA: Data Confidence
Assessment. https://data.jncc.gov.uk/data/18a-1c6a2-7dc3-4ee5-b6fd-09f756d2d30c/
EGM-2-DataConfidenceAssessment-v5.0.pdf (2014).

318. McCabe, C., McBreen, F., & O'Connor, J. East of Gannet and Montrose Fields MPA Monitoring Report 2015 (Version 2). https://data. jncc.gov.uk/data/78cb6096-16a3-4904-9014f17fc56d402a/JNCC-MSS-Report-1-Version2-WEB.pdf.

319. OSPAR. Background Document for Seapen

and Burrowing megafauna communities. https:// www.ospar.org/documents?v=7261 (2010). 320. JNCC. UK Biodiversity Action Plan Priority Habitat Descriptions Mud Habitats in Deep Water. https://data.jncc.gov.uk/data/c9721550-e422-4181-805d-2a0b58afa9d7/UKBAP-BAPHabitats-37-MudHabitatsDeepWater.pdf (2008). 321. Sabatini, M. & Hill, J.M. Sabatini, M. & Hill, J.M. 2008. Nephrops norvegicus Norway lobster. https://dx.doi.org/10.17031/marlinsp.1672.1 (2008).

322. Hibiscus Petroluem. Teal West Development: Environmental Statement. https://assets. publishing.service.gov.uk/government/uploads/ system/uploads/attachment_data/file/1099286/ Teal_West_Environmental_Statement_1_Redacted.pdf (2022).

323. Reid, J. B., Evans, P. G. & Northridge, S. P. Atlas of cetacean distribution in north-west European waters. (Joint Nature Conservation Committee, 2003).

324. DECC. Environmental Statement (ES) Summary and Sign-Off Godwin Development. https:// assets.publishing.service.gov.uk/government/ uploads/system/uploads/attachment_data/ file/599631/TalismanGodwin.pdf (2011). 325. Maldonado, Manuel et al. Sponge Grounds as Key Marine Habitats: A Synthetic Review of Types, Structure, Functional Roles, and Conservation Concerns. in Marine Animal Forests: The Ecology of Benthic Biodiversity Hotspots 145-183 (Springer International Publishing, 2017). 326. Turrell, W. R., Slesser, G., Adams, R. D., Payne, R. & Gillibrand, P. A. Decadal variability in the composition of Faroe Shetland Channel bottom water. Deep Sea Research Part I: Oceanographic Research Papers 46, 1-25 (1999). 327. Bett, B. J. UK Atlantic Margin Environmental Survey: Introduction and overview of bathyal benthic ecology. Continental Shelf Research 21, 917-956 (2001).

328. Tangye, Tom. What else is lurking in the depths of the Faroe-Shetland Sponge Belt MPA? *JNCC Blog* https://jncc.gov.uk/about-jncc/jnccblog/archive/what-else-is-lurking-in-the-depthsof-the-faroe-shetland-sponge-belt-mpa/ (2021). 329. Hastie, G. D., Swift, R. J., Slesser, G. & Turrell, W. R. Sperm whale distribution and seasonal density in the Faroe Shetland Channel. in (2003). 330. Weir, C. R., Pollock, C., Cronin, C. & Taylor, S. Cetaceans of the Atlantic Frontier, north and west of Scotland. *Continental Shelf Research* **21**, 1047–1071 (2001).

331. Macleod, K., Simmonds, M. & Murray, E. Summer distribution and relative abundance of cetacean populations off north-west Scotland. *Journal of the Marine Biological Association of the*

UK 83, 1187-1192 (2003).

332. Vad, J. et al. Environmental controls and anthropogenic impacts on deep-sea sponge grounds in the Faroe-Shetland Channel, NE Atlantic: the importance of considering spatial scale to distinguish drivers of change. *ICES Journal of Marine Science* **77**, 451–461 (2020).

Image Credits

Front cover: Oil rig and vessel at the sunset.

Devil's Hole. Scotland, United Kingdom. North Sea

Expedition. July 2017.© OCEANA Carlos Minguell

Page 3: Harbor Porpoise (Phocoena phocoena), North Sea Photographer: Peter Verhoog / Buiten-beeld / Minden Pictures Page 5: Lion's mane jellyfish (Cyanea capillata), juveniles of whiting (Merlangius merlangus) and Oceana diver. Aberdeenshire, Scotland, United Kingdom. North Sea Expedition. July 2017.© OCEANA Juan Cuetos Page 8: Oil spill in the Ventanilla sea. © OCEANA Sebastián Castañeda Page 9: Oil rig at the sunset and support vessels. Devil's Hole, United Kingdom. North Sea Expedition. July 2017. © OCEANA Juan Cuetos Page 13: View of the coast with seabirds colonies in the cliffs. Aberdeenshire, Scotland, United Kingdom. North Sea Expedition. July 2017. © OCEANA Juan Cuetos Page 13: View of the coast with seabirds colonies in the cliffs. Aberdeenshire, Scotland, United Kingdom. North Sea Expedition. July 2017. © OCEANA Juan Cuetos Page 21: Ocean Quahog. Skagerrak. North Sea Expedition. July 2017. © OCEANA Juan Cuetos Page 22: Lophelia coral, JM Roberts (Changing Oceans Expedition 2012) Page 23: Encrousting sponge (Myxilla incrustans) and brittle stars. Aberdeenshire, Scotland, United Kingdom. North Sea Expedition. July 2017. © OCEANA Juan Cuetos Page 28: Great spider crab (Hyas araneus) and hydrozoans on kelp. Aberdeenshire, Scotland, United Kingdom. North Sea Expedition. July 2017. © OCEANA Juan Cuetos Page 31: Fire boat response crews battle the blazing remnants of the off shore oil rig Deepwater Horizon April 21. A Coast Guard MH-65C dolphin rescue helicopter and crew document the fire aboard the mobile offshore drilling unit Deepwater Horizon, while searching for survivors April 21. Public domain Page 34: Oil spill clean-up in the Ventanilla sea. © OCEANA Sebastián Castañeda Page 35: Dead man's fingers (Alcyonium digitatum) on a rock with polychaete cf. (Pomatoceros triqueter) and algae and common sunstar (Crossaster papossus). Wuddy rocks at St Abb's Head, Scotland, United Kingdom. 2017 North Sea Expedition.© OCEANA Juan Cuetos Page 39: Dead man's fingers (Alcyonium digitatum) on a rock with a common sunstar (Crossaster papossus). Wuddy rocks at St Abb's Head, Scotland, United Kingdom. 2017 North Sea Expedition.© OCEANA Juan Cuetos

Accessibility

The image included on the cover and the following pages have been digitally altered for this report: 3, 16 and 38.

Oceana DOI code Oceana DOI 10.5281/zenodo.7786071